



CRUISE REPORT



R/V Aranda

Cruise 1/2017

Combine 1/2017 Leg 1 18th - 23th January, 2017

This report is based on preliminary data and is subject to changes.

Cruise 1/2017, Combine1

18th – 23th January, 2017

Chief scientist: Harri T. Kankaanpää

INTRODUCTION

The main aim of the cruise was to monitor hydrography, nutrient situation and oil contamination in the Gulf of Finland as part of the HELCOM/MONAS Combine programme (Combine1), and the national MSFD programme for hydrography and harmful substances.

Altogether 23 stations were visited in the Gulf of Finland and the western entrance to the Gulf of Finland (Figure 1, Table 1).

At every station CTD (salinity, temperature, fluorescence, O_2 concentration profile and pressure), pH, ammonia/ammonium concentration and nutrient concentrations were measured using rosette-bottled samples. In addition to the CTD/rosette profile, these parameters were also measured from near-bottom water samples (1 m aboved the seafloor). Oil contamination was examined using subsurface water from one meter depth at selected stations. Additional samples for QA measurements were taken at station LL7. Novel *in situ* instruments for hydrographic measurements were also used.

The environmental set up prior to the cruise was strongly influenced by the easterly-wind-driven water circulation (inflow of deep water) in December 2016 and the high seas (efficient surface mixing) in mid-January 2017.

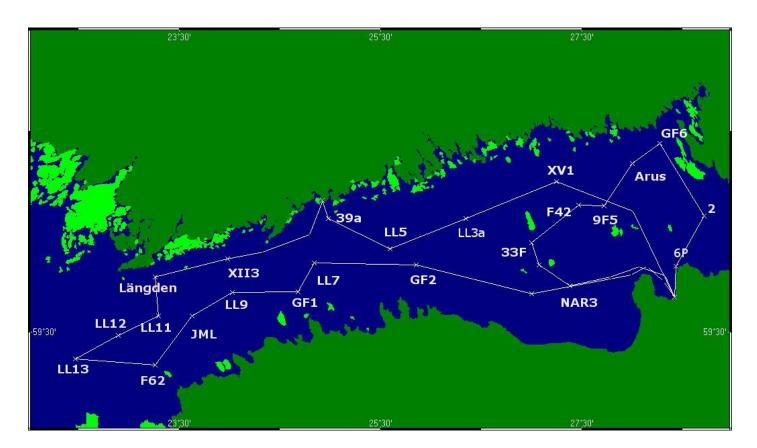


Fig. 1. Research stations and the approximate route of R/V Aranda during the cruise of Combine1 Leg within the Gulf of Finland and its western entrance during January 18 – 23, 2017.

SUMMARY OF CHEMICAL AND PHYSICAL STATUS

The hydrodynamic events during late 2016 effect together with the effective mixing had resulted in homogenisation of the uppermost section of the water column (CTD profiles in images) of and highly elevated phosphate and silicate concentrations (Figs. 2 and 3) in the upper layer of the water column. The increase in phosphate concentrations was notable in the central and especially the eastern Gulf of Finland. The same applied to silicate. Record-high phosphate concentrations in the uppermost water column were encountered in a few cases (e.g. XV1: 1.47 μ M, F62: 0.95 μ M and GF6: 1.47 μ M).

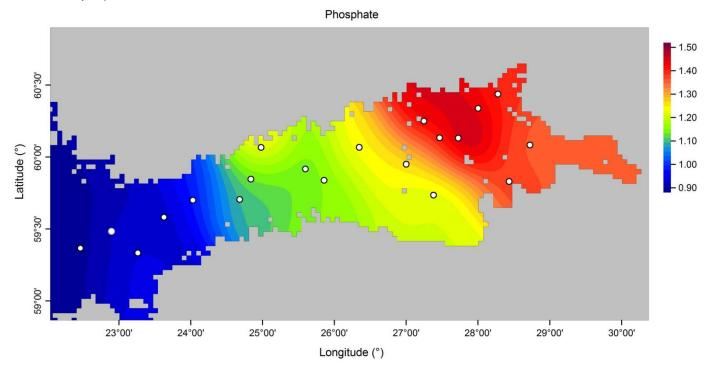


Fig. 2. Interpolated phosphate concentration values at 1 m depth. Scale unit is μ M. Observation stations are marked with white circles.

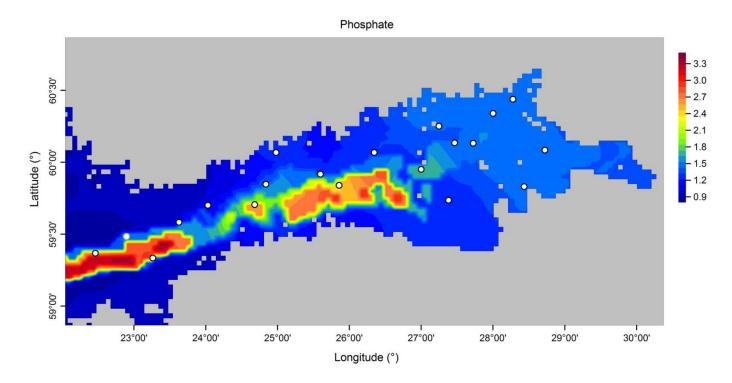


Fig. 3. Interpolated phosphate concentration values at 1 m above the seafloor. Scale unit is μ M. Observation stations are marked with white circles.

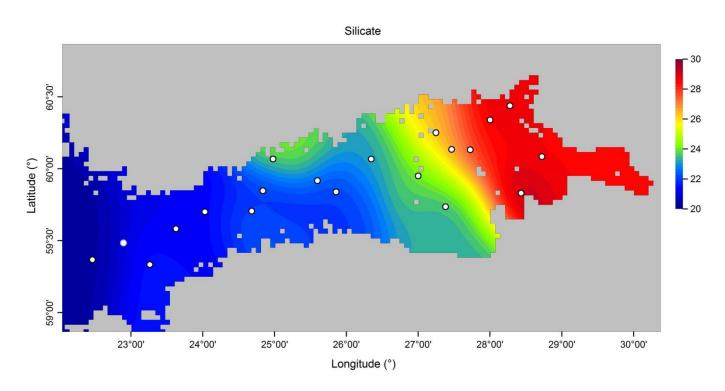
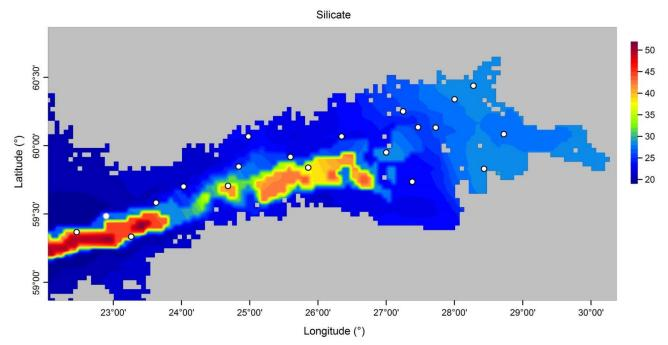


Fig. 4. Interpolated silicate concentration values at 1 m depth. Scale unit is μM . Observation stations are marked with white circles.



5. Interpolated silicate concentration values at 1 m above the seafloor. Scale unit is μM . Observation stations are marked with white circles.

Fig.

Oxygen conditions

Along the main Gulf of Finland depression, in the west and central areas, there was very little or no oxygen in the deep water layer. The areal coverage of near-bottom environments with less than 4 ml O_2 /l had increased, extending more to the central Gulf of Finland compared to 2016. The western Gulf of Finland has remained hypoxic, but was now with higher oxygen concentrations compared to 2016. Toxic H_2S was not detected.

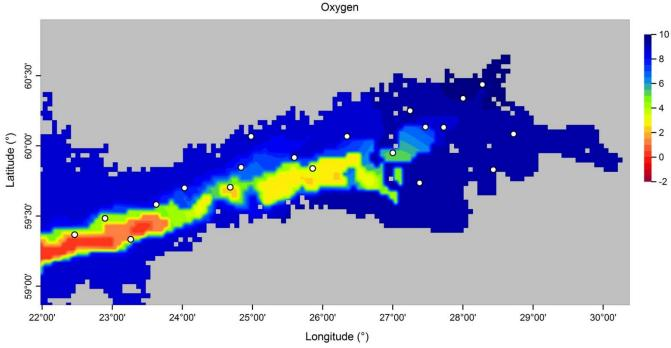


Fig. 6. Interpolated oxygen concentrations (ml O_2 / I seawater) at 1 m above seafloor. Observation stations are marked with white circles.

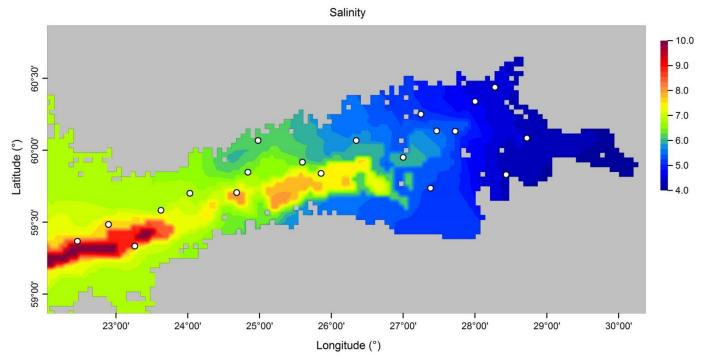


Fig. 7. Interpolated salinity values (PSU) at 1 m above seafloor. Observation stations are marked with white circles

The largest near-bottom salinities were overall somewhat diluted compared to situation in 2016. At the same time, the near-bottom salinities outside the main depression showed small increase

Oil In the uppermost water colum

The concentrations of dissolved and dispersed oil at 1 m depth were all below the 1.0 μ g l⁻¹ threshold value set by the Intergovernmental Oceaographic Commission . The concentrations were at a level that has been typical for the winter season, i.e. between 0.1 and 0.6 μ g l⁻¹.

OBSERVATION STATIONS AND MEASUREMENTS

Total number of stations during the cruise was 23. Activities are listed in Table 1.

Station	CTD	Hydrography	H ₂ S/pH/T/O ₂ sond	Nutrients	Oil samples	Miscellaneous
		pH, O ₂ , H ₂ S, SAL				
		NH ₃ /NH ₄ ⁺				
39A	Х	X	X	Х		surface water for laboratory experiments
LL5	Х	X		Х		
LL3A	X	X		Х	X	
XV1	X	X		X		
6P	X	X		X		
2	X	X		X	X	
GF6	X	X		X	X	
Arus	X	X		X		
9F5	X	X		X		
F42	X	X		X	X	
33F	X	Χ		X		
NAR3	X	X		X		
GF2	X	X	X	X	X	
LL7	X	X		X	X	Quality station; parallel oil samples
GF1	X	X		X		
LL9	X	X		X		
JML	X	X		X		
F62	X	X	X	X		
LL13	X	X	X	X		
LL12	X	X		X	X	
LL11	X	X		X		
LÄNGDEN	X	X		X		
XII3	X	X		X		

Table 1. List of stations and monitoring activities.

Operational use of the in situ pH/H₂S/T/P/O₂ probe

The sond was used to to examine operational monitoring. Data on *in situ* pressure, pH, $[H_2S]$, T and $[O_2]$ were gathered in the central and western Gulf of Finland and the Gulf of Finland entrance area.



Figure 8. Group photo of the scientific crew during the Combine 1 Leg 1, 2017 cruise. From left to right: Riikka Hietala, Eva Luostarinen, Susanna Hyvärinen, Pekka Kosloff, Jere Riikonen, Tanja Kinnunen, Ilkka Lastumäki, Harri Kankaanpää, Irina Andrejeva and Jan-Erik Bruun.

SCIENTIFIC STAFF

Chief scientist: Kankaanpää Harri T.

Participants: Bruun Jan-Erik

> Hyvärinen Susanna Kinnunen Tanja Luostarinen Eva Lastumäki Ilkka Riikonen Jere Hietala Riikka Kosloff Pekka Andrejeva Irina

Master: Jaakko Helanto

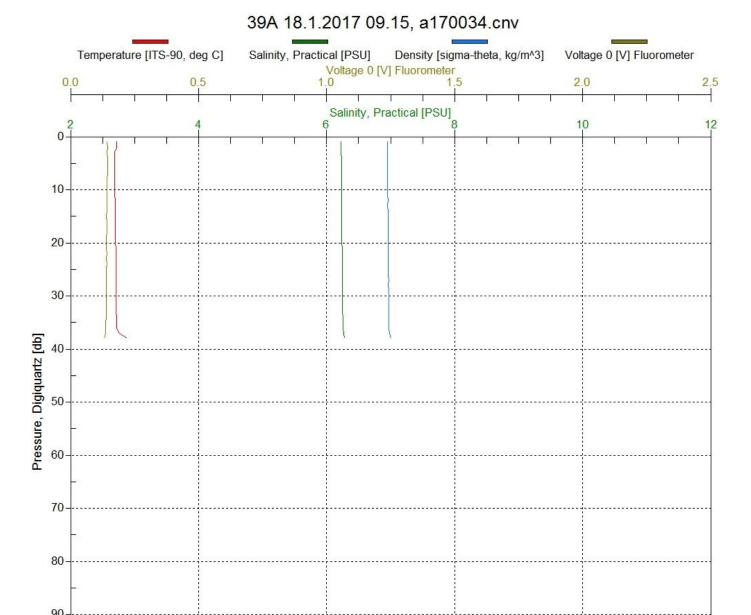
Departure from Helsinki on Wednesday January 18, 2017 at 10:11 local time

Arrival to Helsinki on Monday January 23, 2017 at 11:15 local time

Harbours visited: Ust-Luga, January 19, 2017 at 08.30 Finnish time; Ust-Luga, January 20, 2017 at 20:00 Finnish time.

LIST OF STATIONS (coordinates are in WGS-84)												
	lex	Station	Lat/Lon		•	Date	Time (UTC)					
01	0034	39A	N60.0401	E024.5881		20170118						
01	0035	LL5		E025.3581		20170118						
01	0036	LL3A	N60.0403	E026.2081	68.00	20170118	1730					
01	0037	XV1	N60.1500	E027.1482	63.00	20170118	2100					
01	0038	6P	N59.4980	E028.2600	28.00	20170119	1331					
01	0039	2	N60.0504	E028.4335	39.00	20170119	1630					
01	0040	GF6	N60.2031	E028.0011	44.00	20170119	2115					
01	0041	ARUS	N60.2623	E028.1666	26.00	20170119	2347					
01	0042	9F5	N60.0790	E027.4350	50.00	20170120	0247					
01	0043	F42		E027.2794		20170120						
01	0044	33F		E027.0000								
01	0045	NAR3	N59.4413	E027.2290	69.00	20170120	1032					
01	0046	GF2	N59.5031	E025.5141	85.00	20170121	0715					
01	0047	LL7	N59.5079	E024.5027	102.00	20170121	1420					
01	0048	LL7LAATU	N59.5079	E024.5027	102.00	20170121	1645					
01	0049	GF1	N59.4230	E024.4093	84.00	20170121	1940					
01	0050	LL9	N59.4202	E024.0182	67.00	20170121	2321					
01		JML		E023.3762								
01	0052	F62	N59.2001	E023.1581	95.00	20170122	0600					
01	0053	LL13				20170122						
01	0054			E022.5381								
01	0055	LL11		E023.1781			2025					
01	0056	LANGDEN		E023.1577			2237					
01	0057	XII3	N59.5201	E023.5881	22.00	20170123	0219					

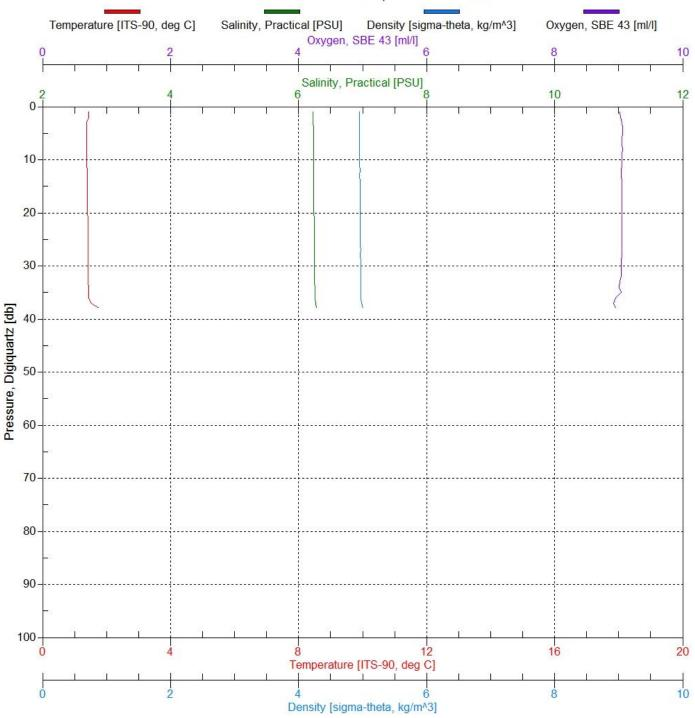
Appendix 1. CTD profiles obtained during the cruise.

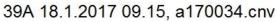


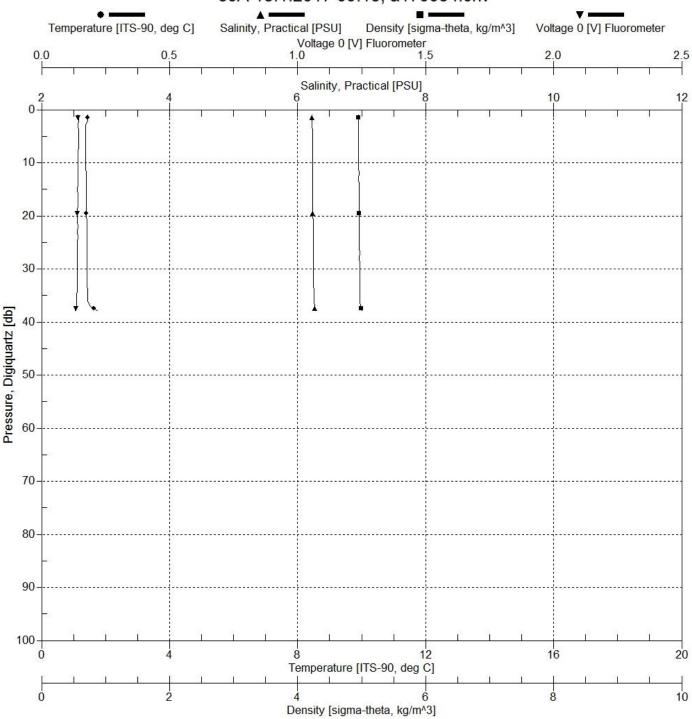
Temperature [ITS-90, deg C]


Density [sigma-theta, kg/m^3]

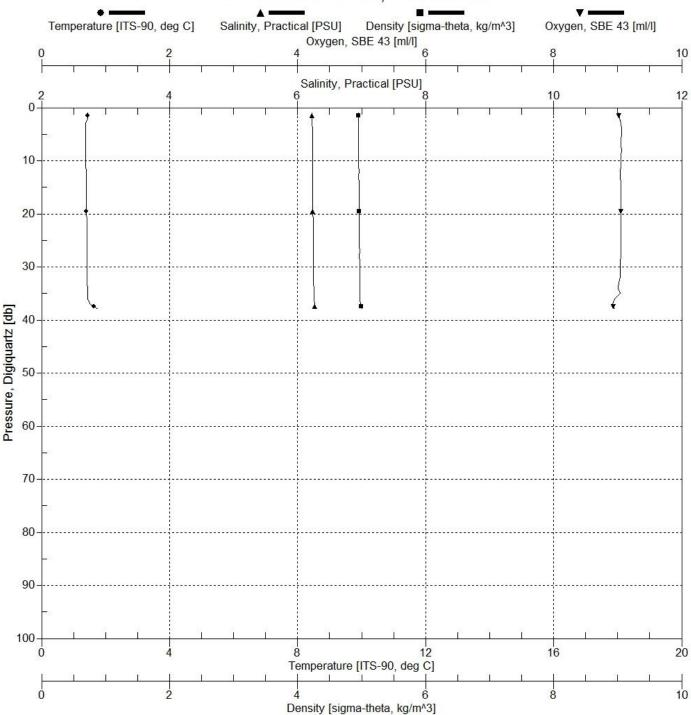
39A 18.1.2017 09.15, a170034.cnv



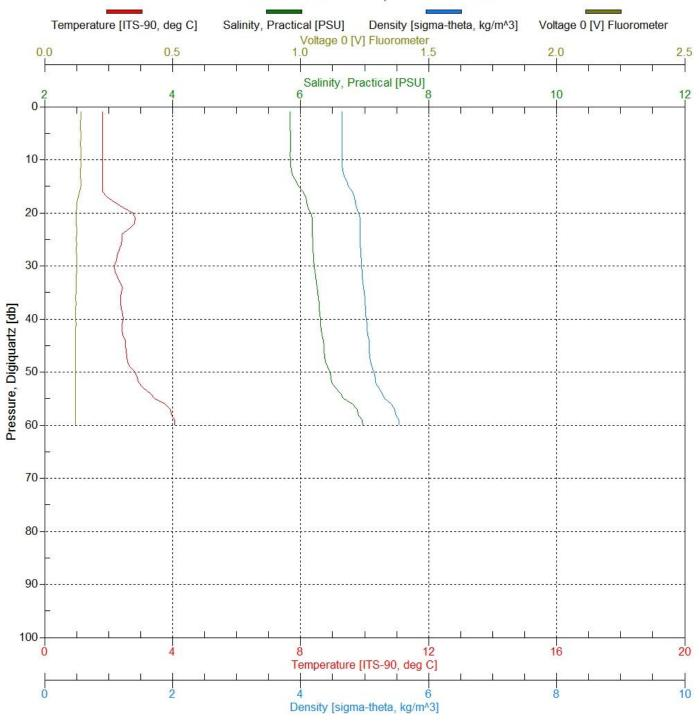




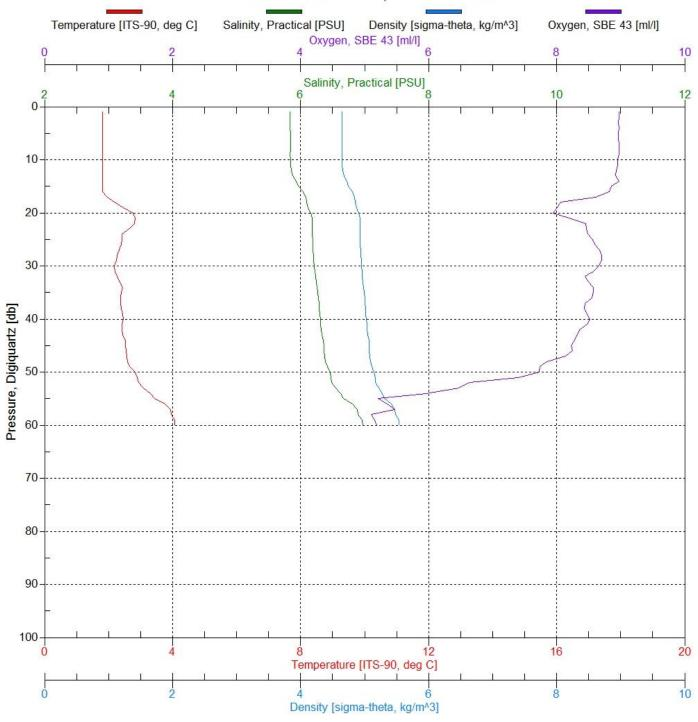


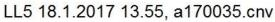


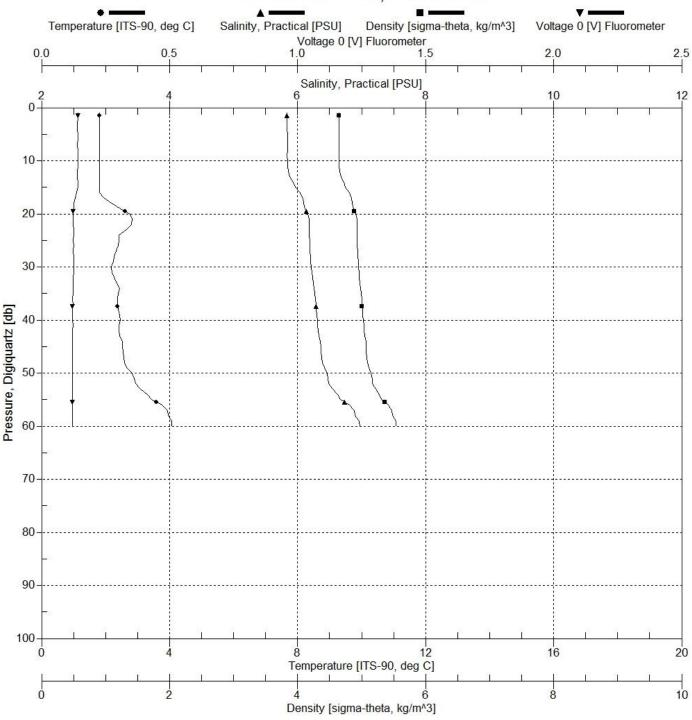
LL5 18.1.2017 13.55, a170035.cnv




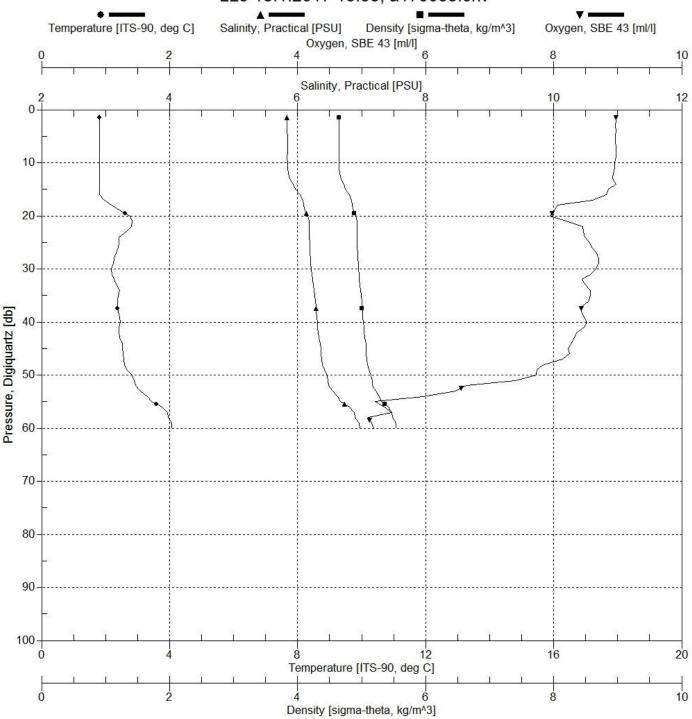
LL5 18.1.2017 13.55, a170035.cnv



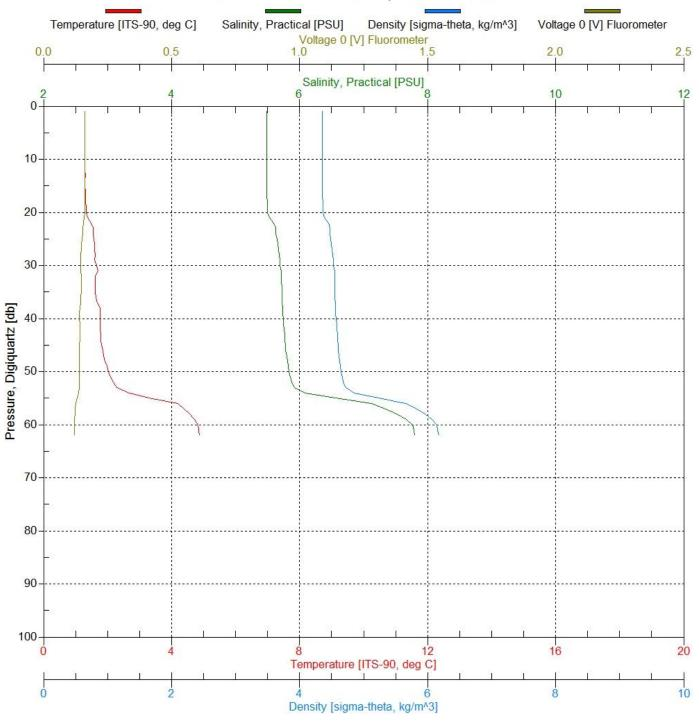




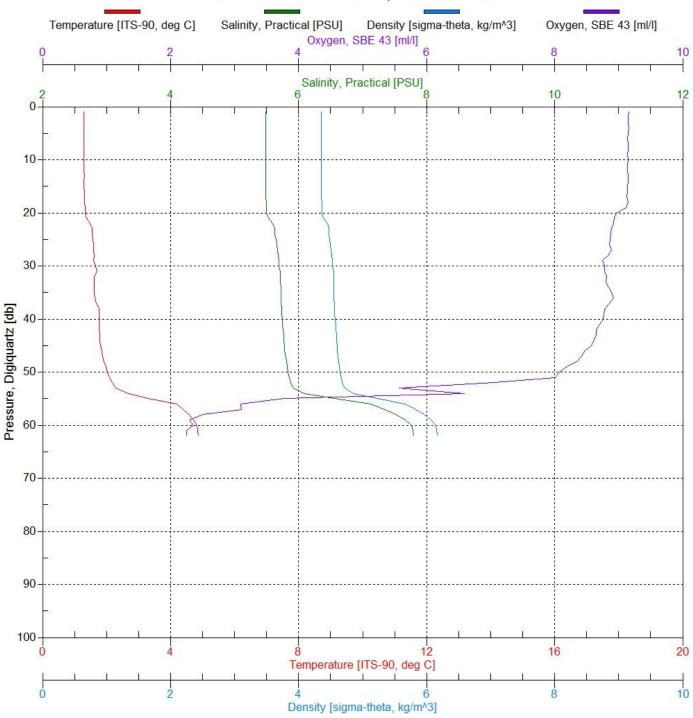


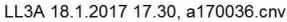


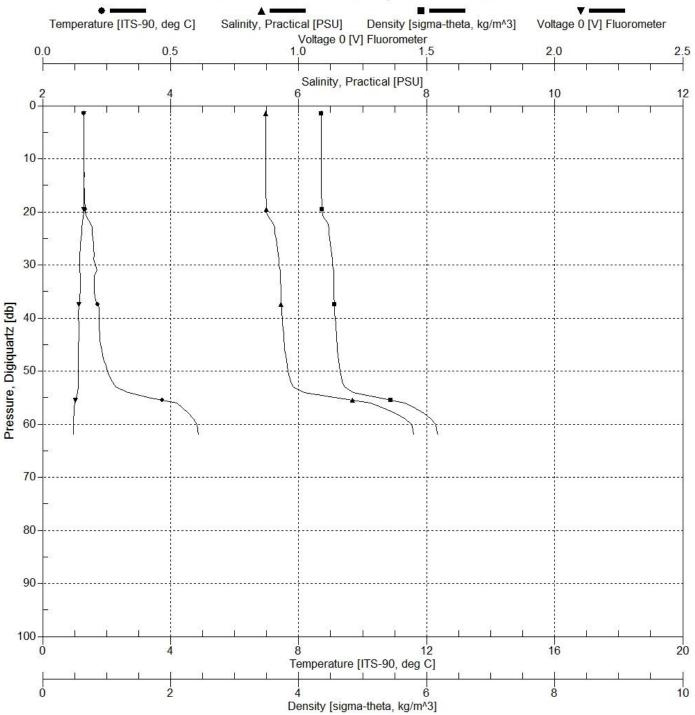
LL3A 18.1.2017 17.30, a170036.cnv




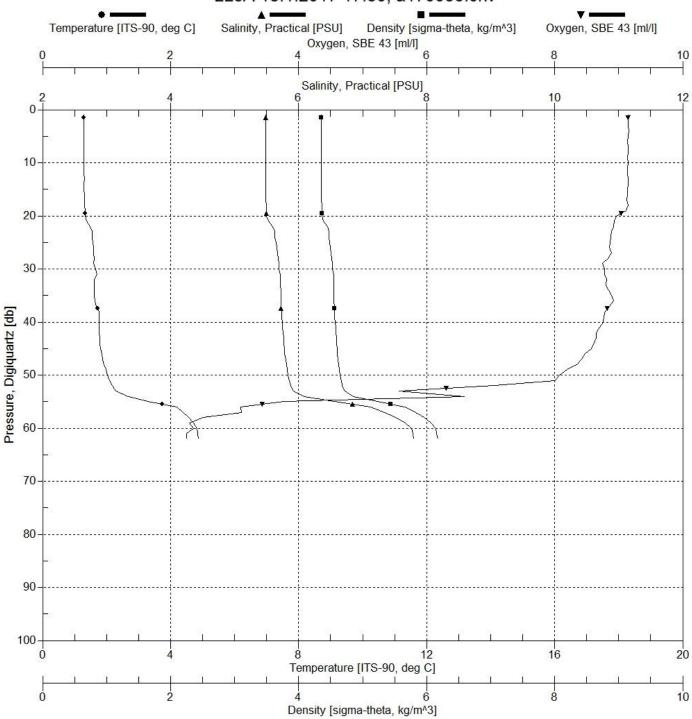
LL3A 18.1.2017 17.30, a170036.cnv



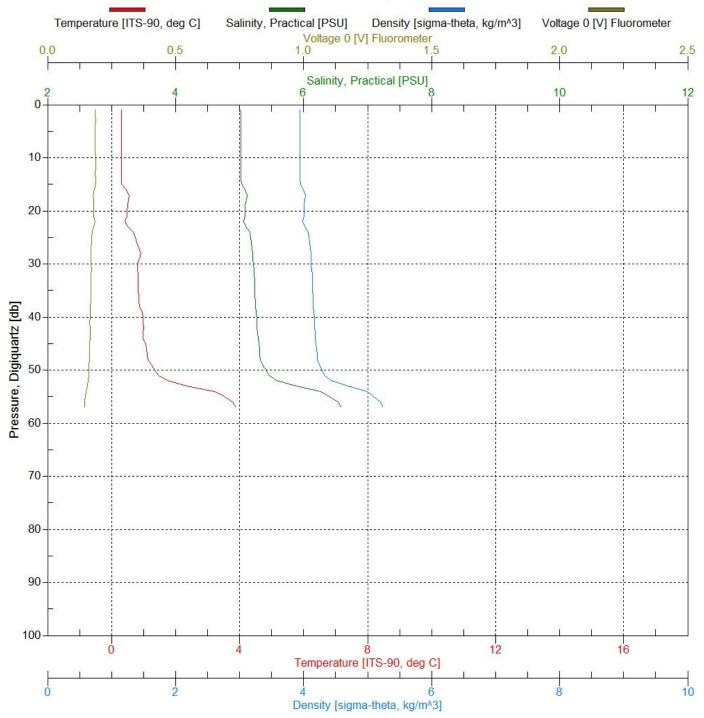




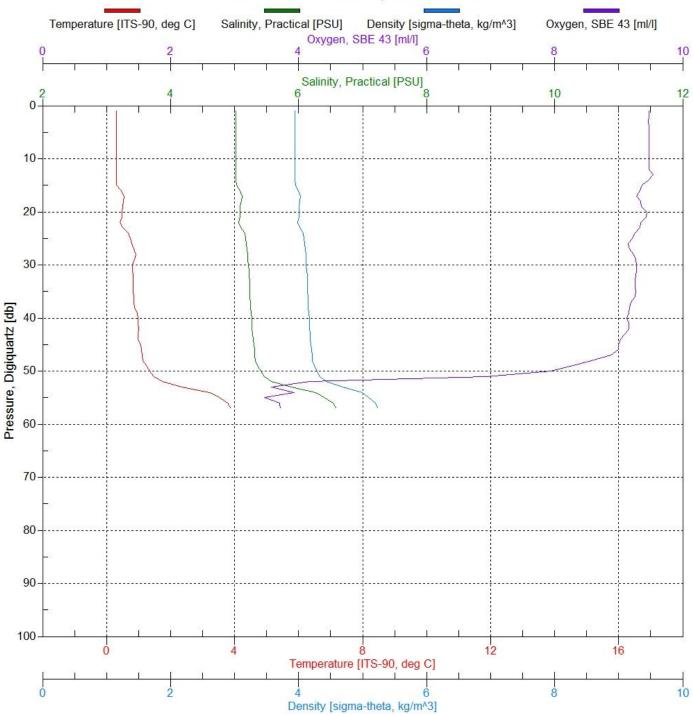


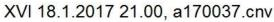


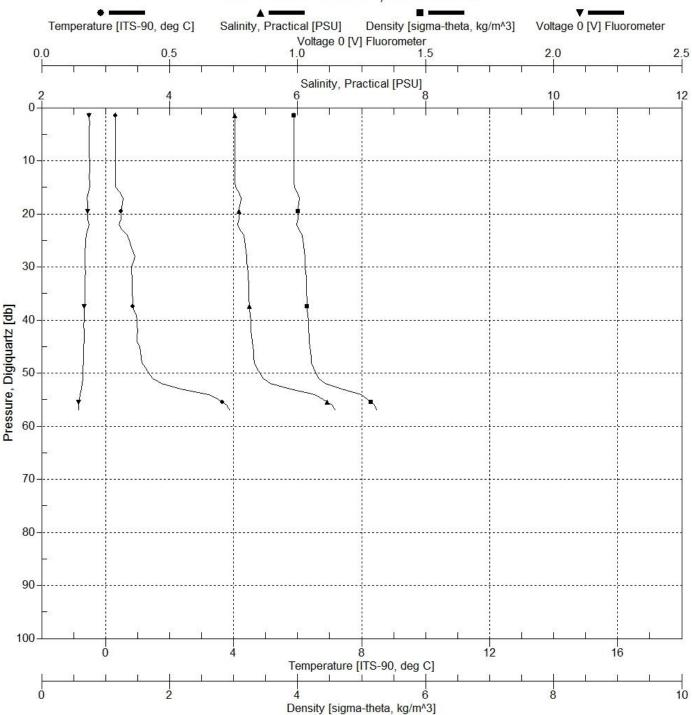
XVI 18.1.2017 21.00, a170037.cnv




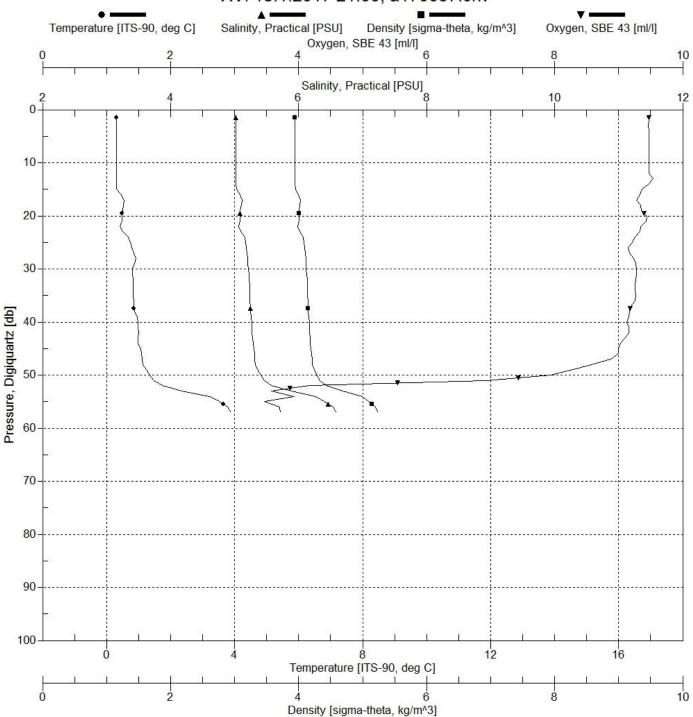
XVI 18.1.2017 21.00, a170037.cnv



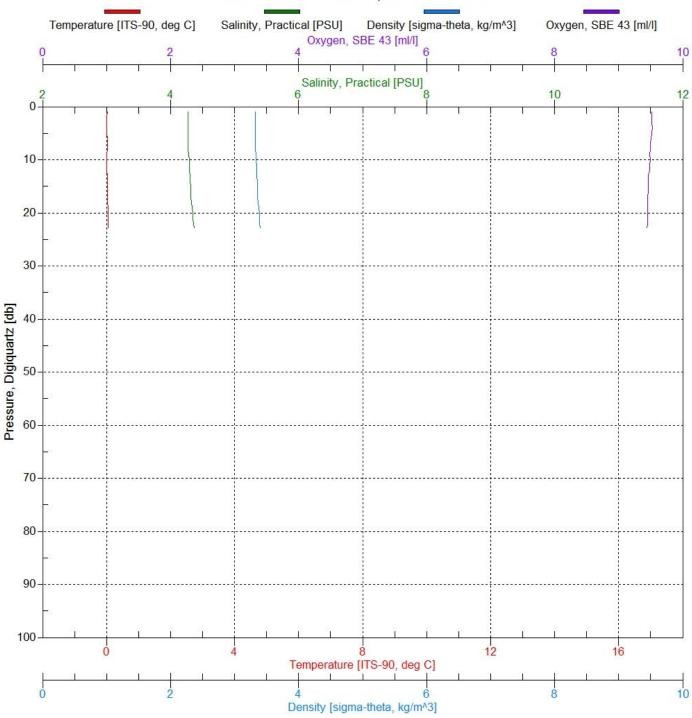


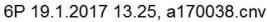


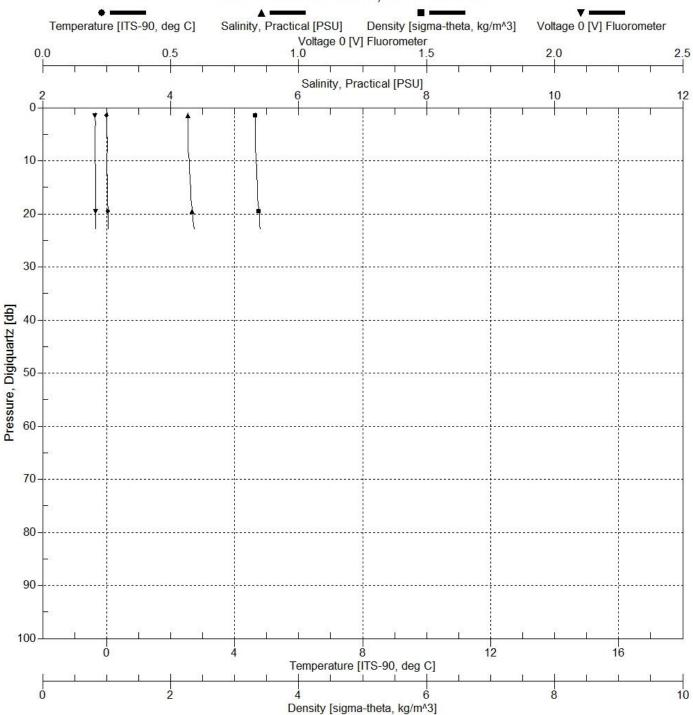





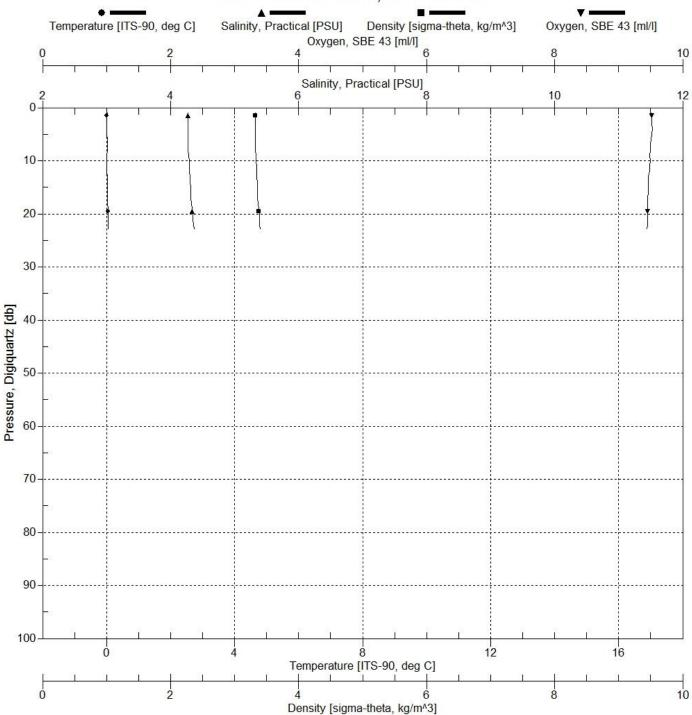
6P 19.1.2017 13.25, a170038.cnv



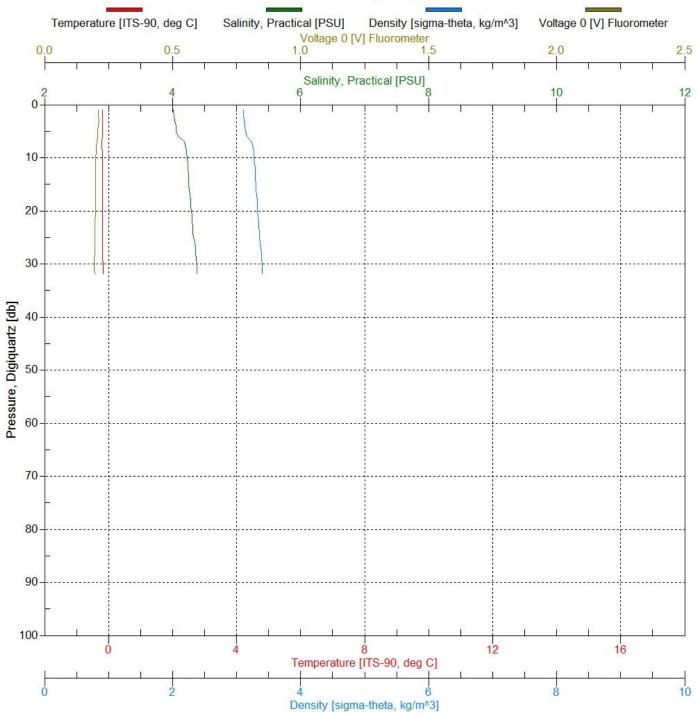




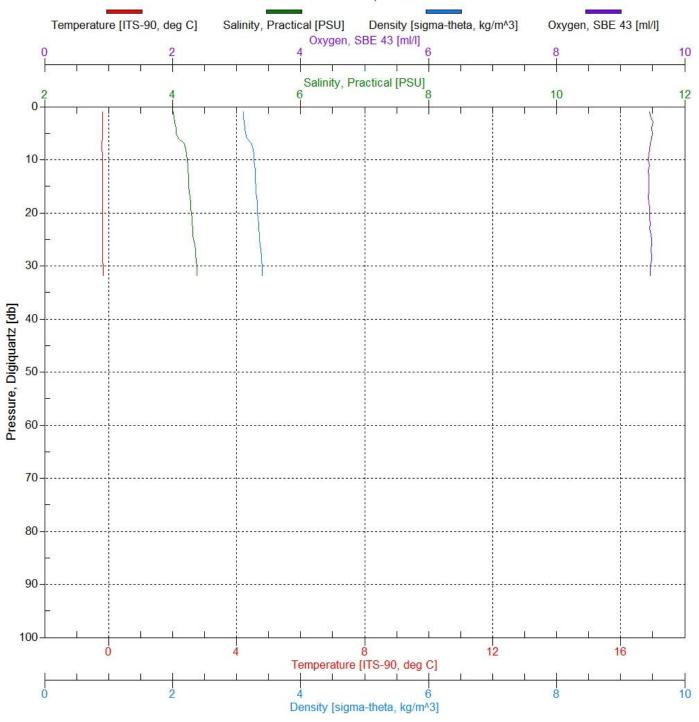




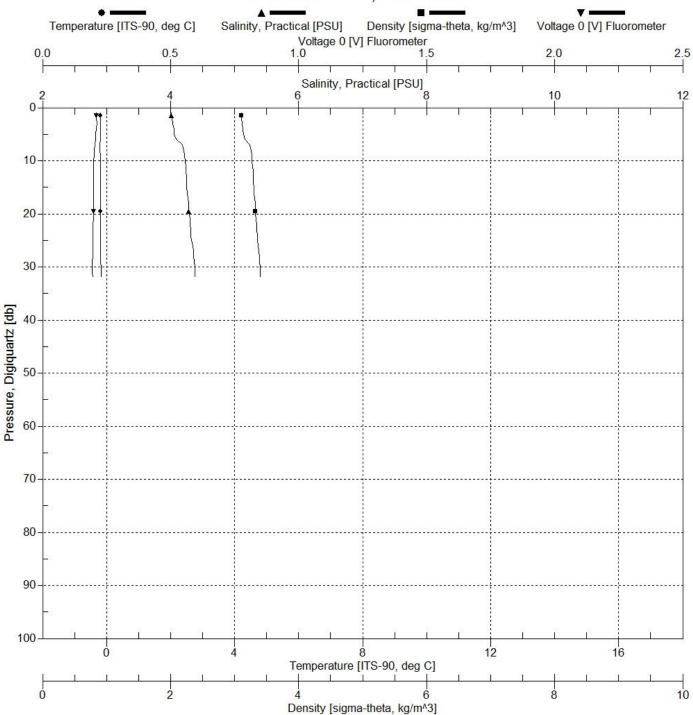
2 19.1.2017 16.30, a170039.cnv



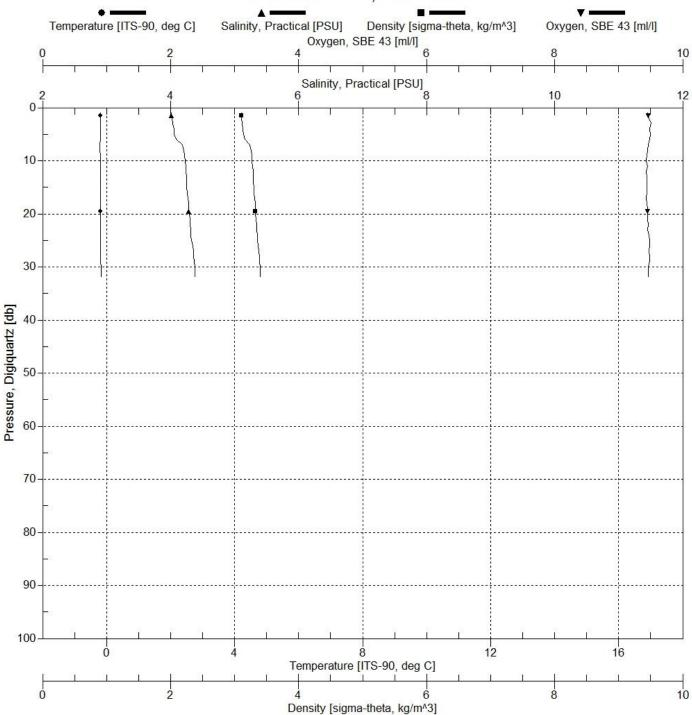
2 19.1.2017 16.30, a170039.cnv



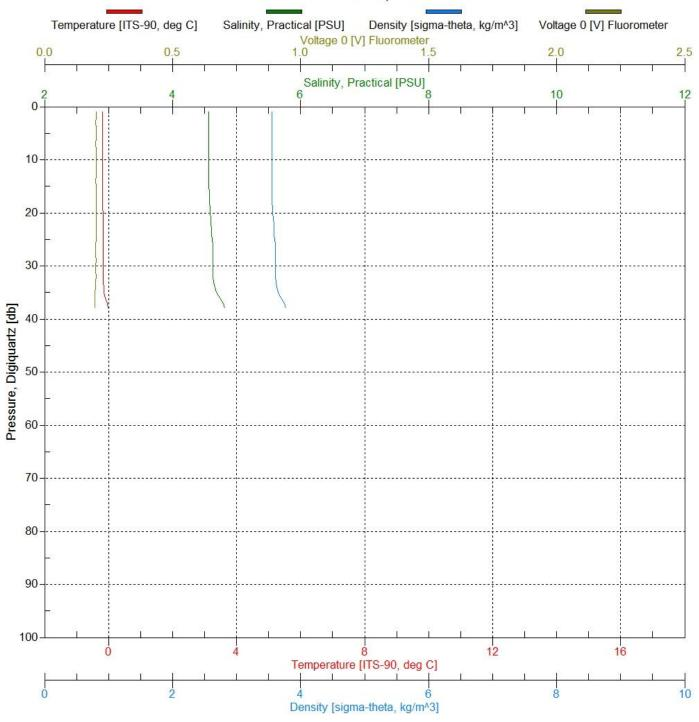




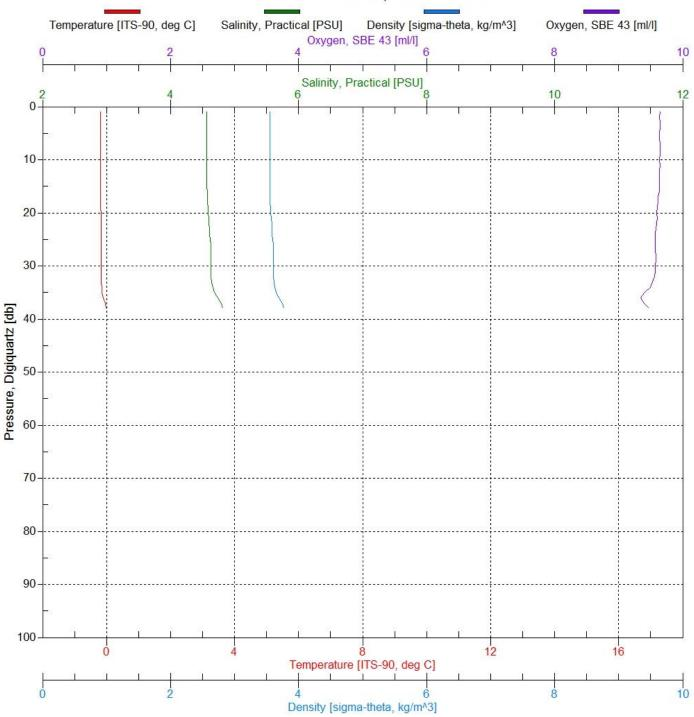


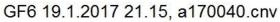


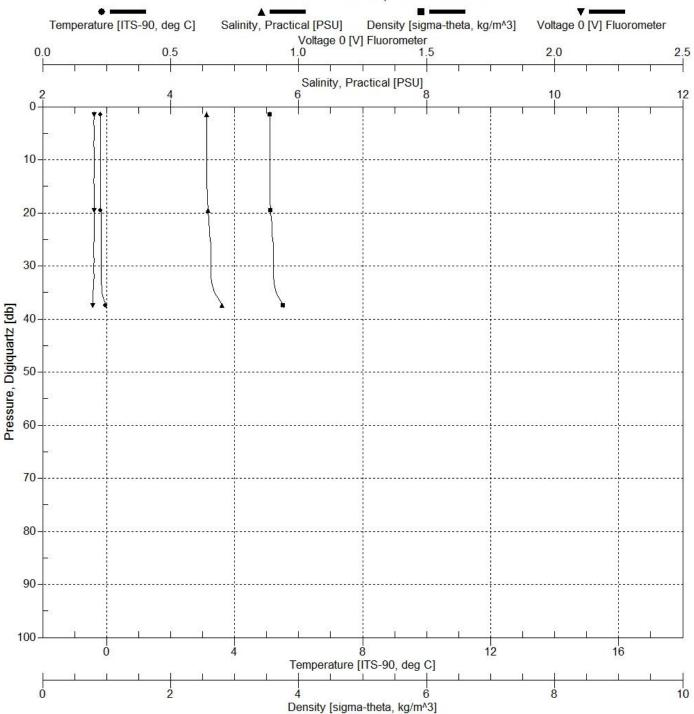
GF6 19.1.2017 21.15, a170040.cnv

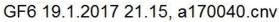


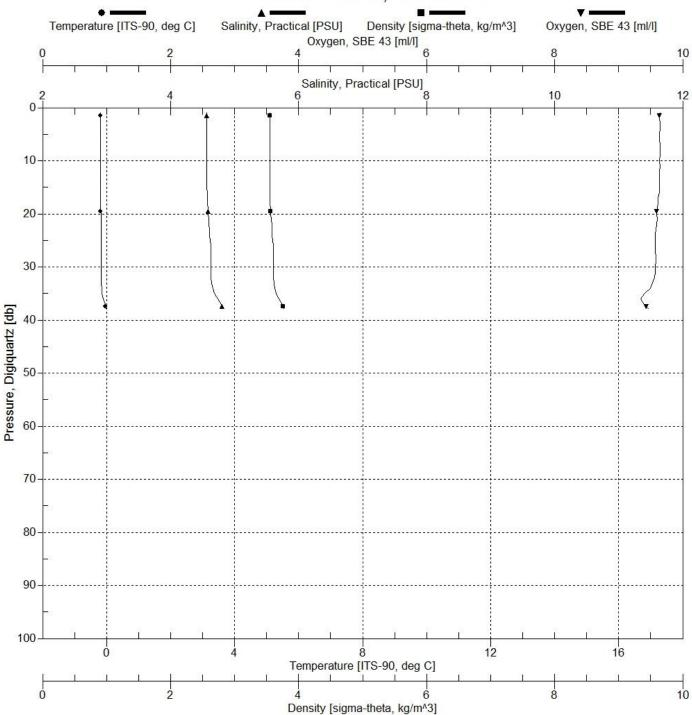
GF6 19.1.2017 21.15, a170040.cnv



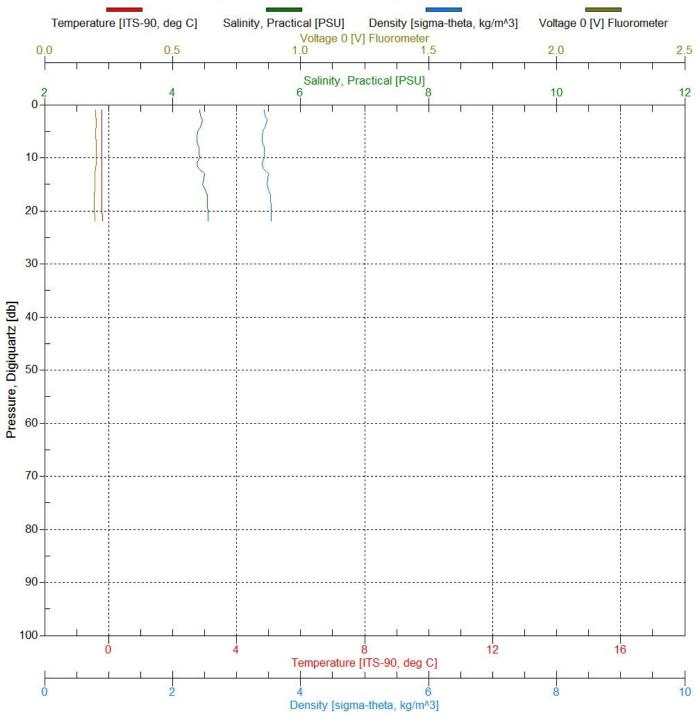




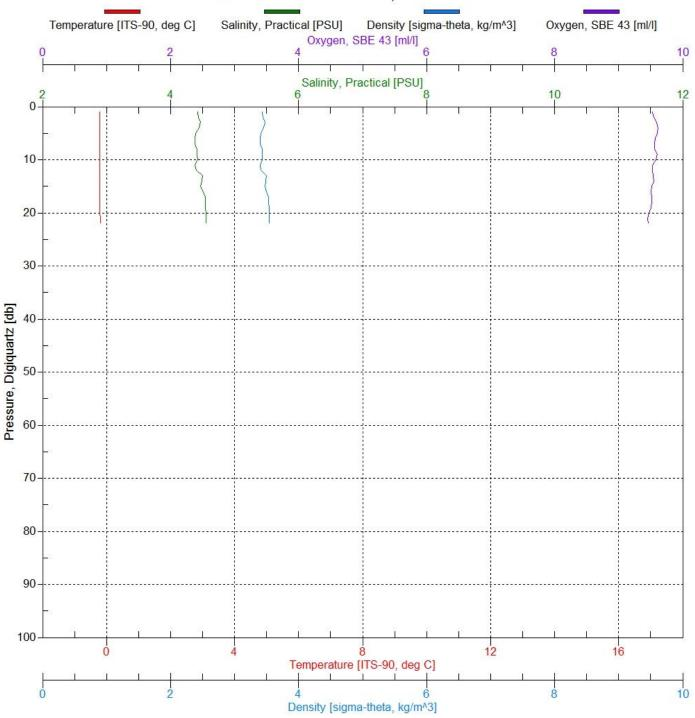




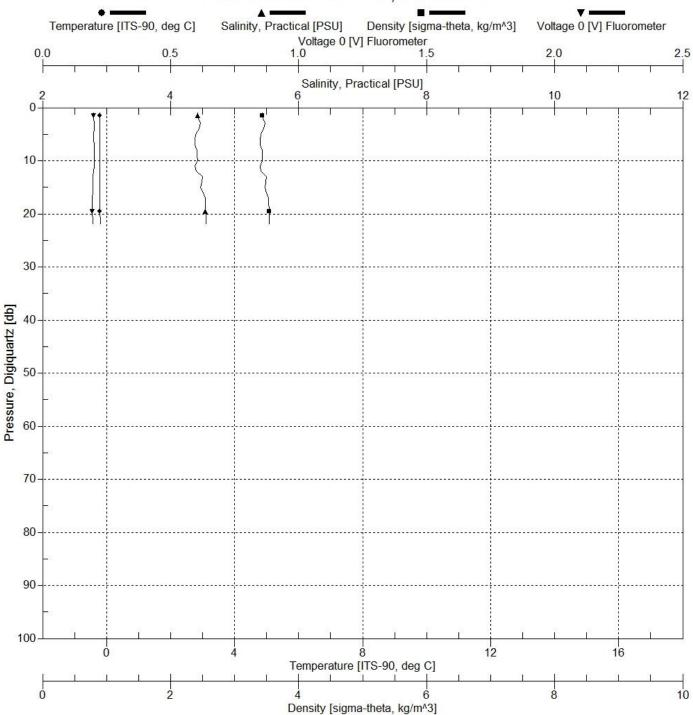
ARUS 19.1.2017 23.50, a170041.cnv



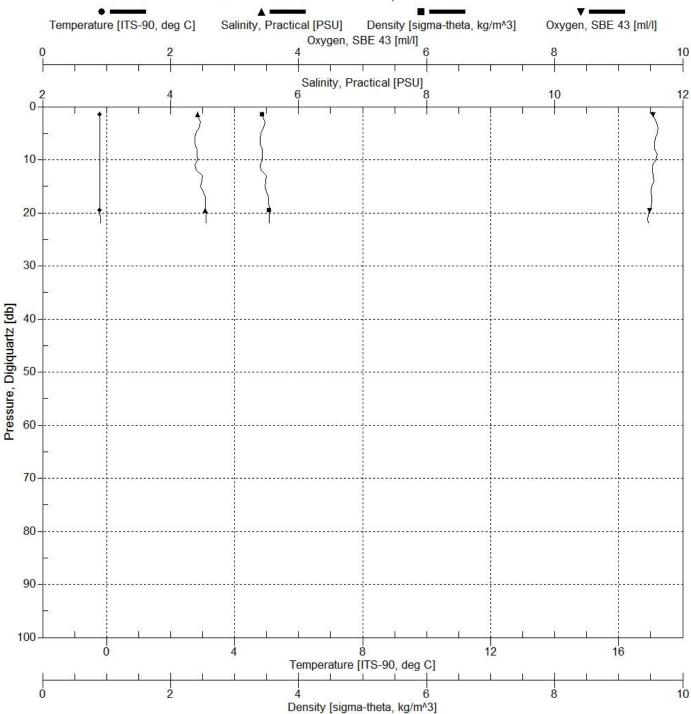
ARUS 19.1.2017 23.50, a170041.cnv



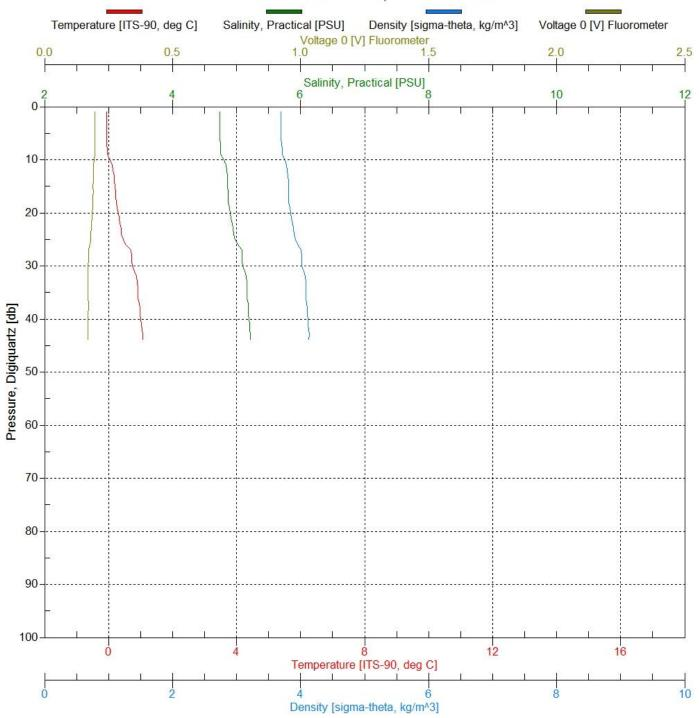




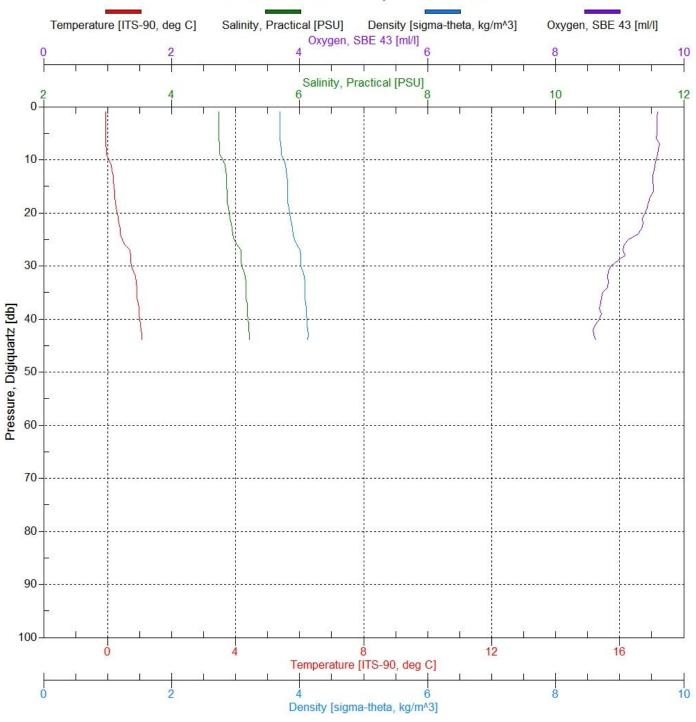


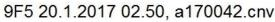


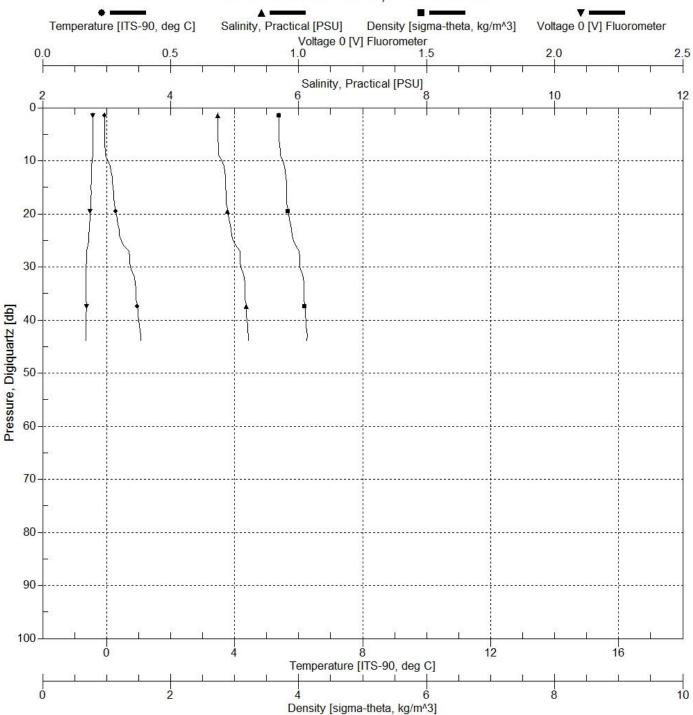
9F5 20.1.2017 02.50, a170042.cnv




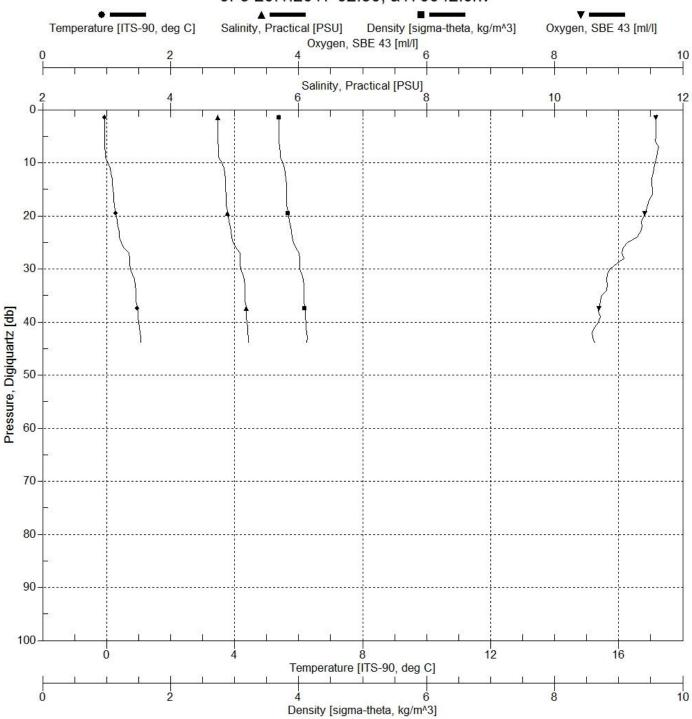
9F5 20.1.2017 02.50, a170042.cnv



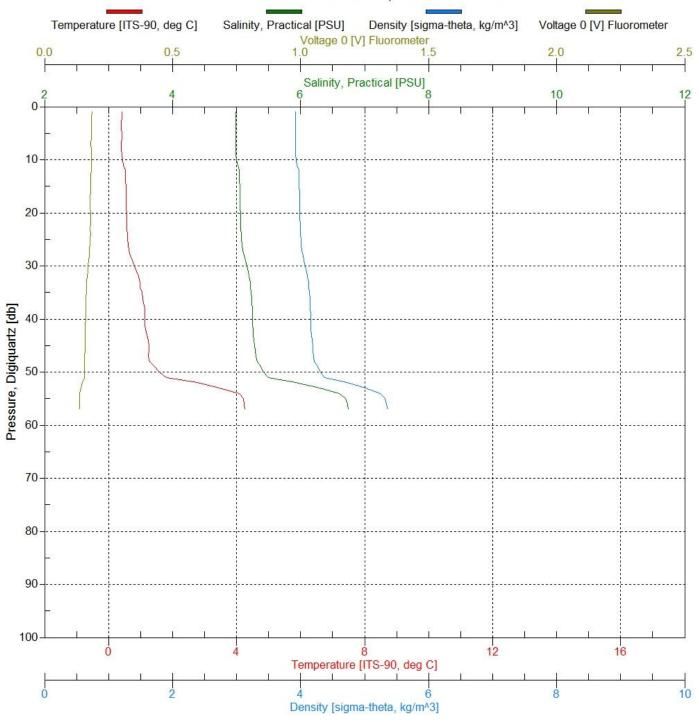




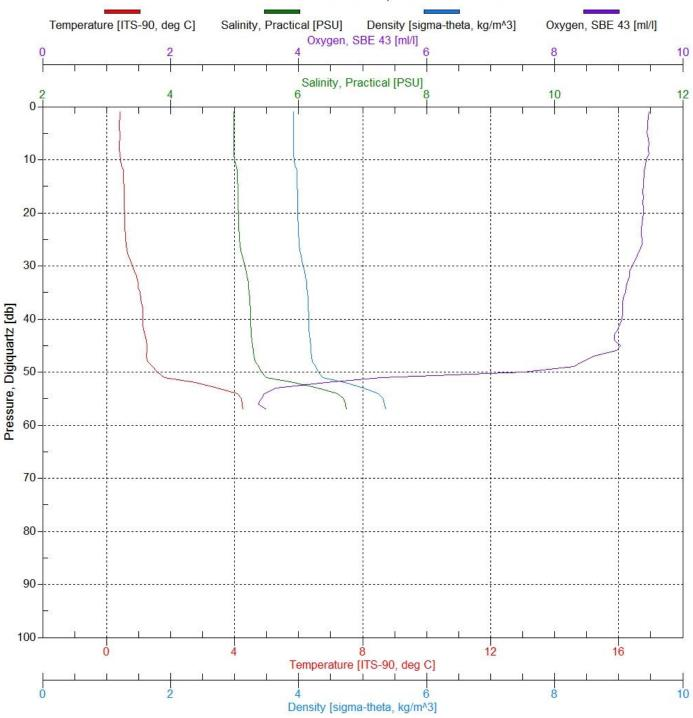


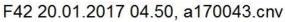


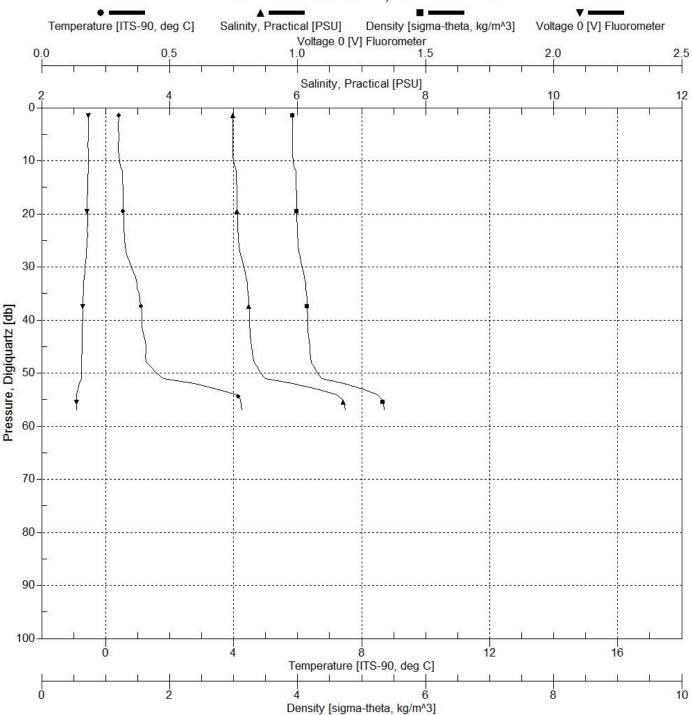
F42 20.01.2017 04.50, a170043.cnv




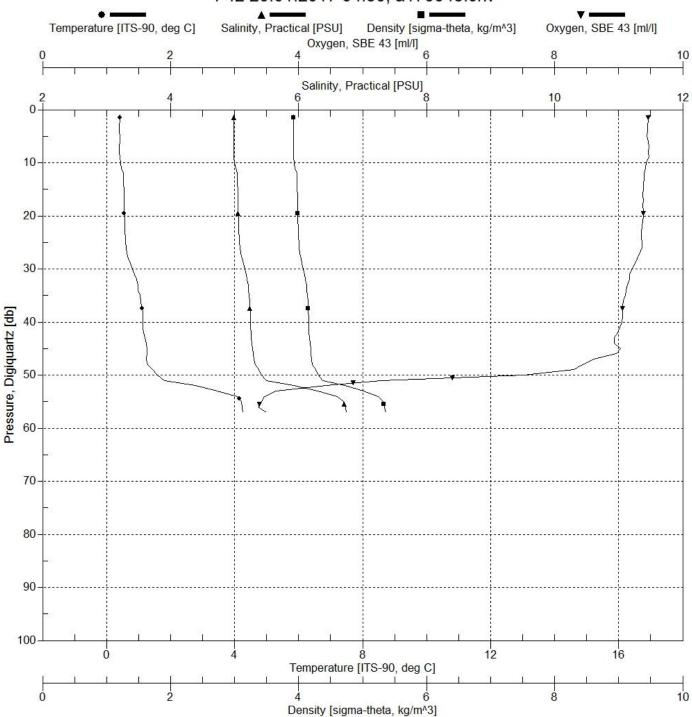
F42 20.01.2017 04.50, a170043.cnv



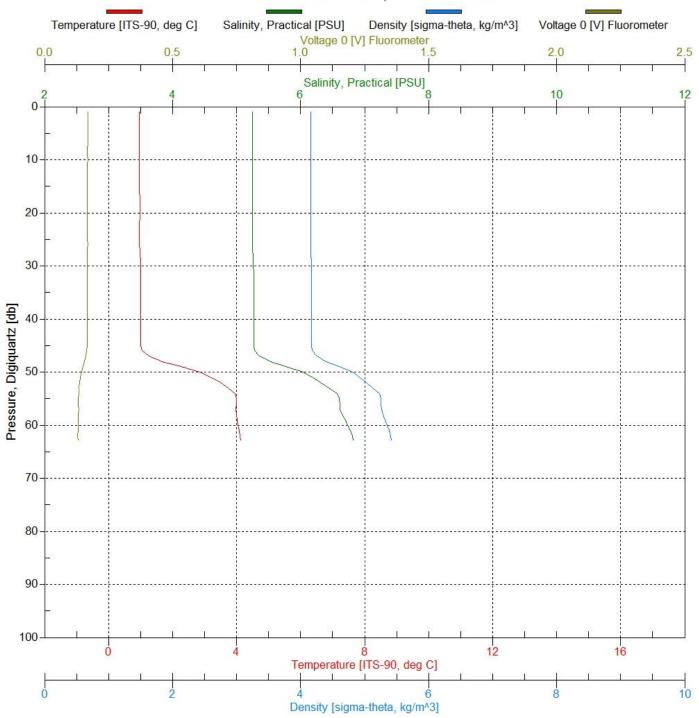




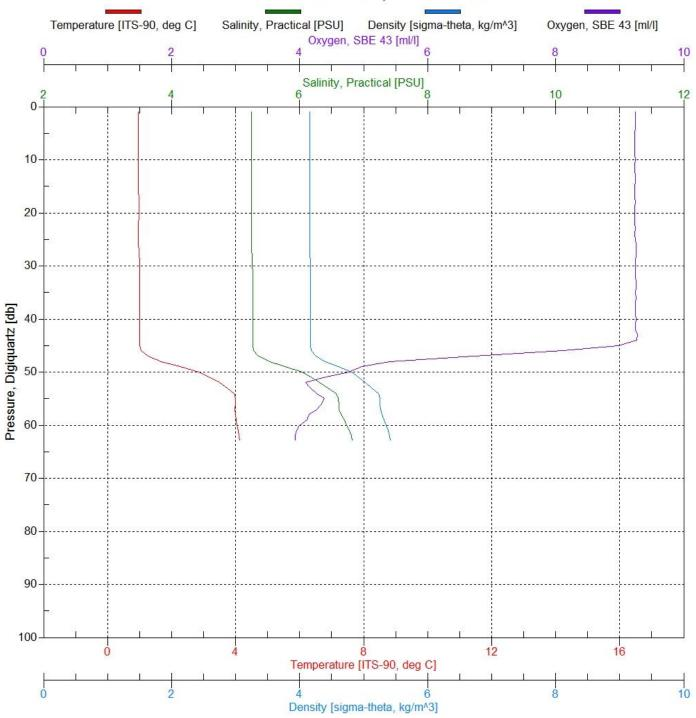


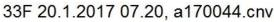


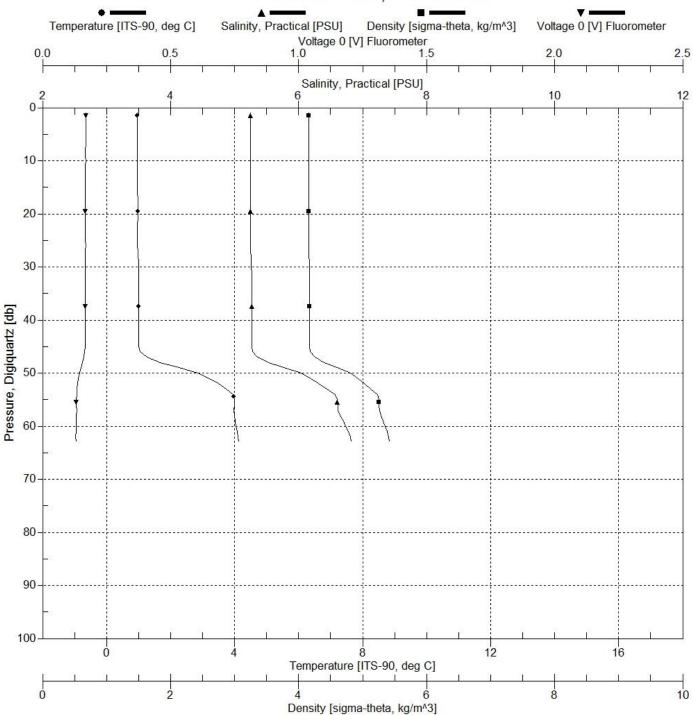
33F 20.1.2017 07.20, a170044.cnv




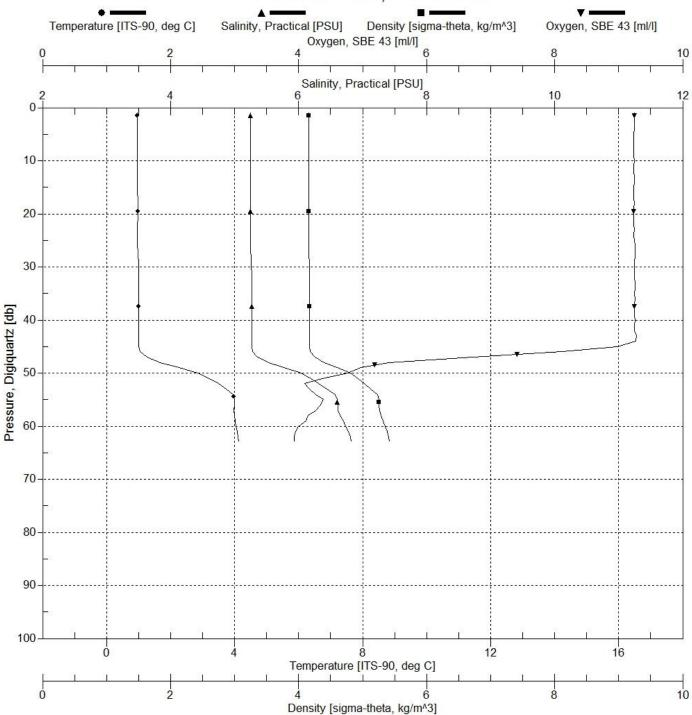
33F 20.1.2017 07.20, a170044.cnv



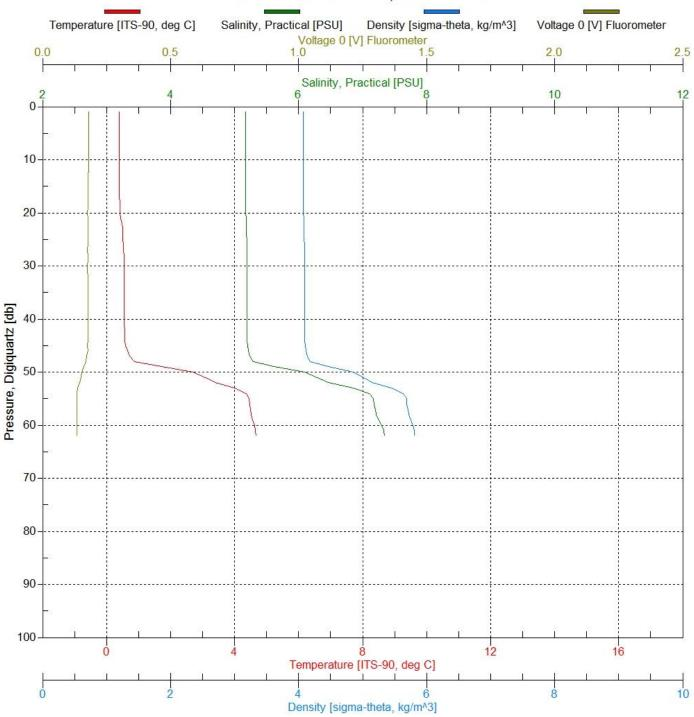




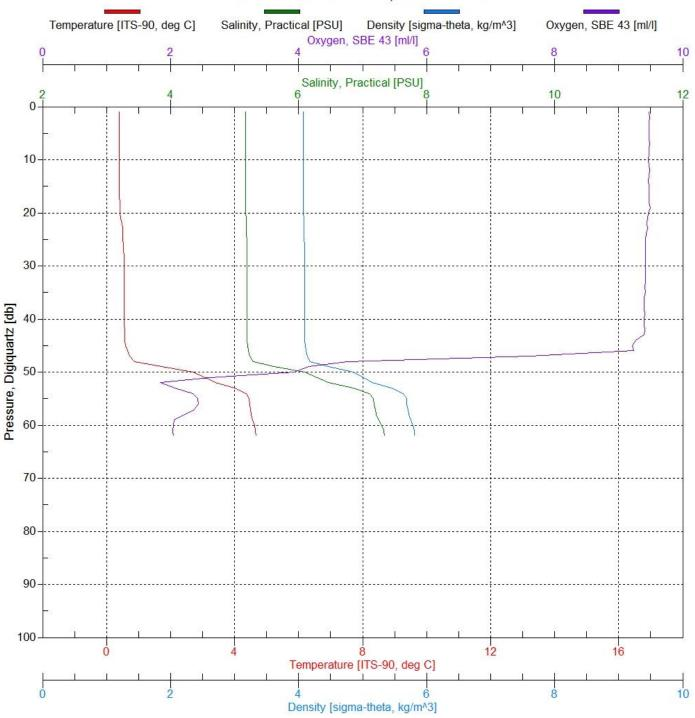




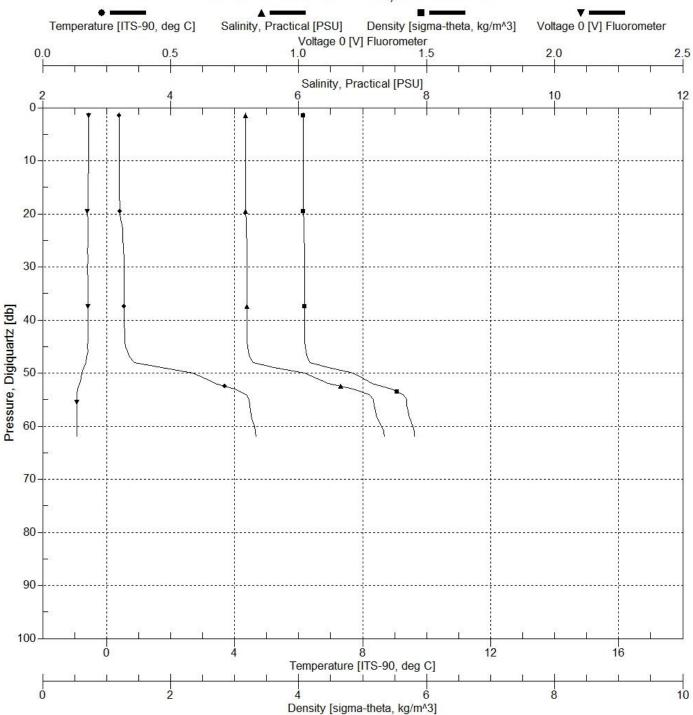
NAR3 20.1.2017 10.40, a170045.cnv



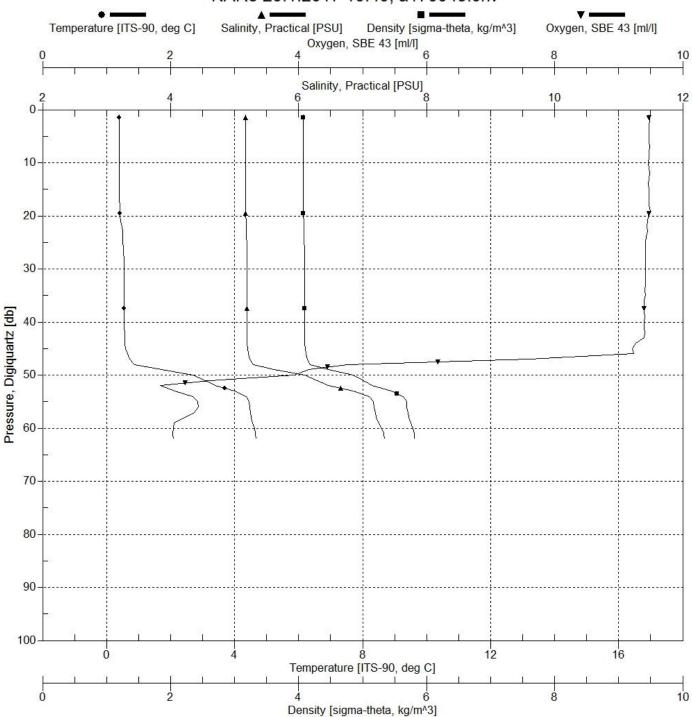
NAR3 20.1.2017 10.40, a170045.cnv



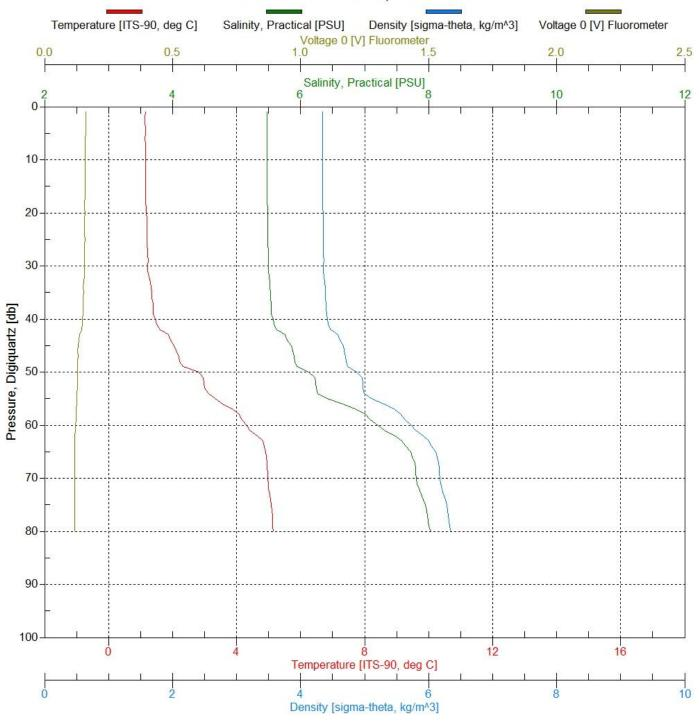
NAR3 20.1.2017 10.40, a170045.cnv



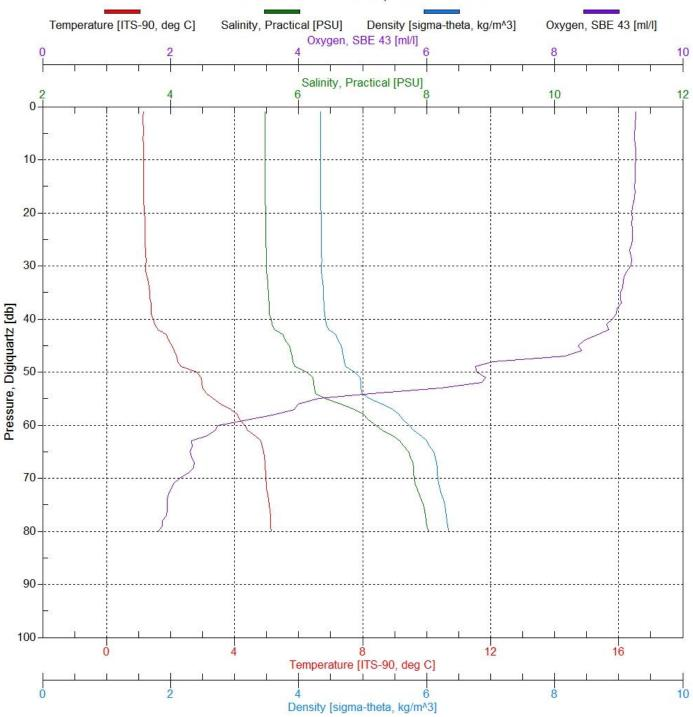




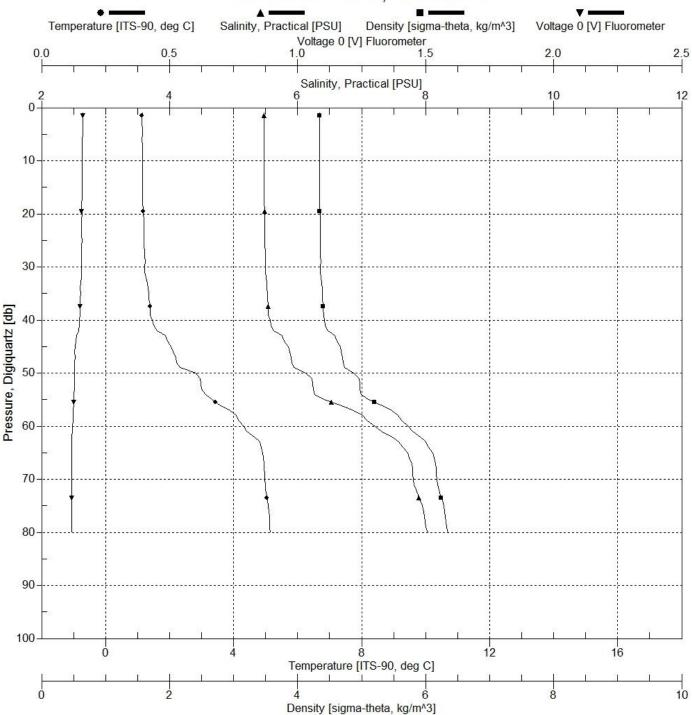
GF2 21.1.2017 07.15, a170046.cnv



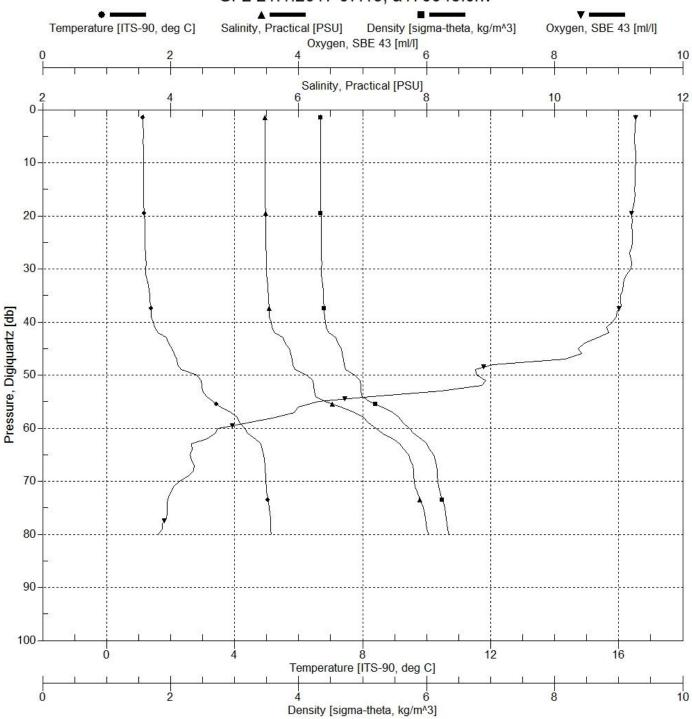
GF2 21.1.2017 07.15, a170046.cnv



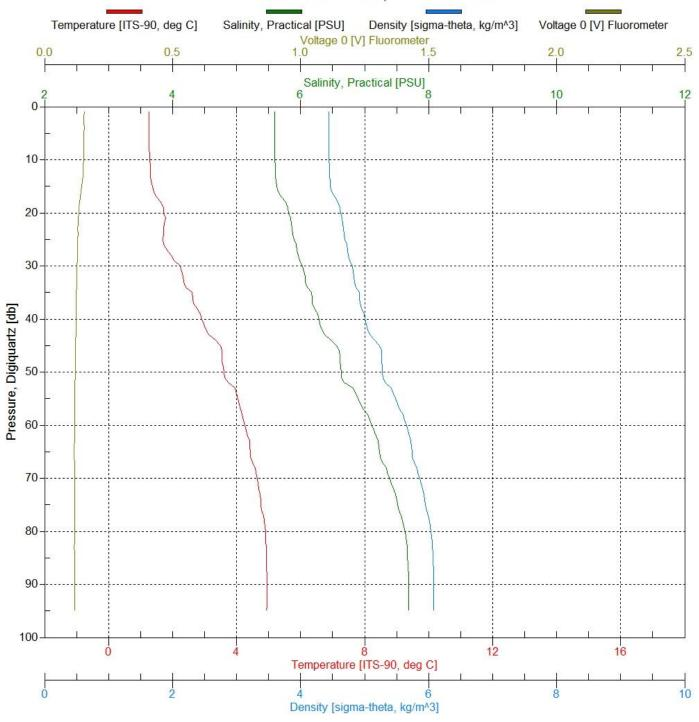




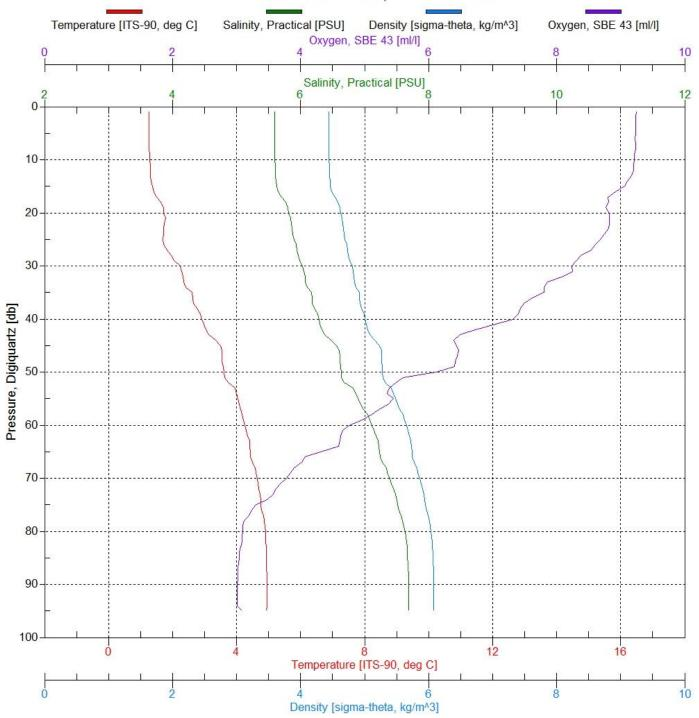




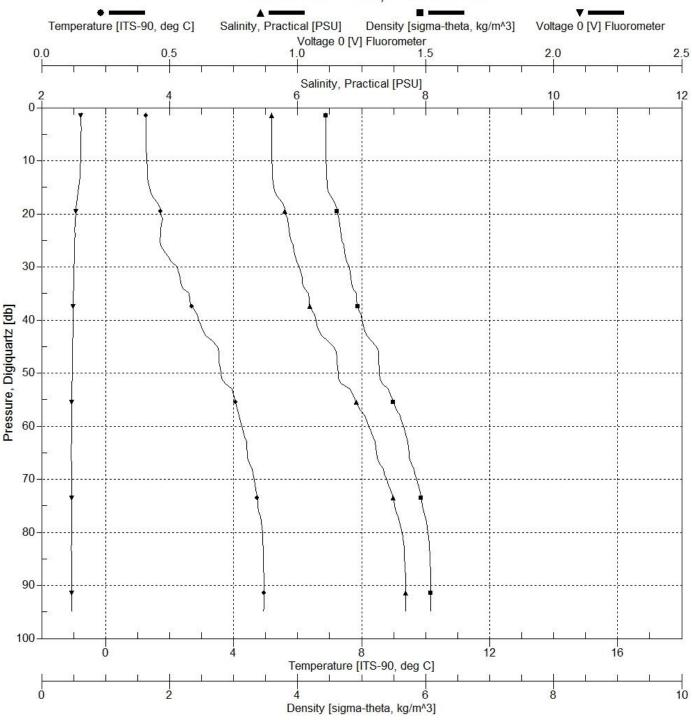
LL7 21.1.2017 14.25, a170047.cnv

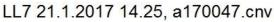


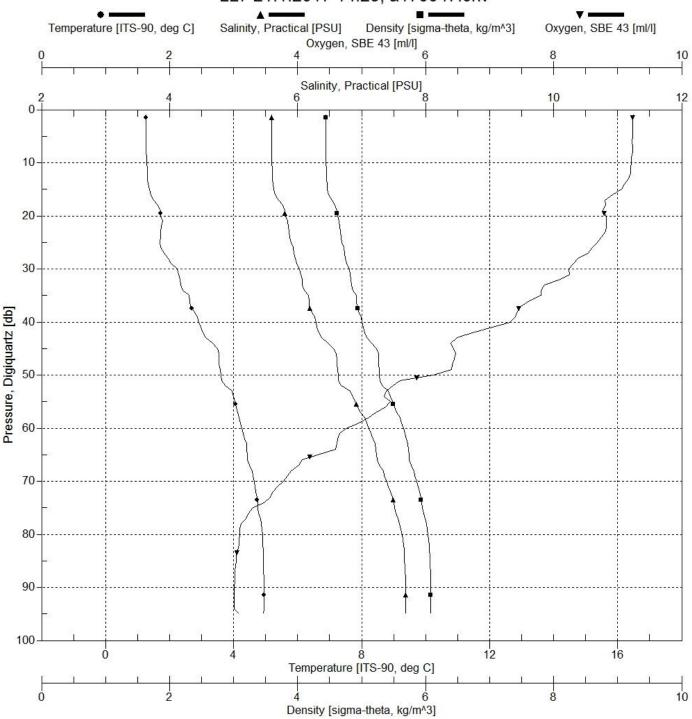
LL7 21.1.2017 14.25, a170047.cnv



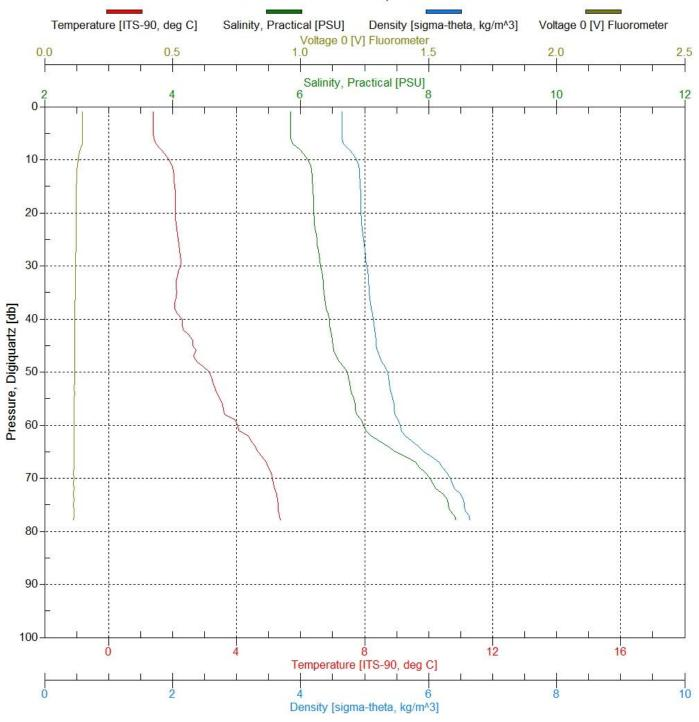
LL7 21.1.2017 14.25, a170047.cnv



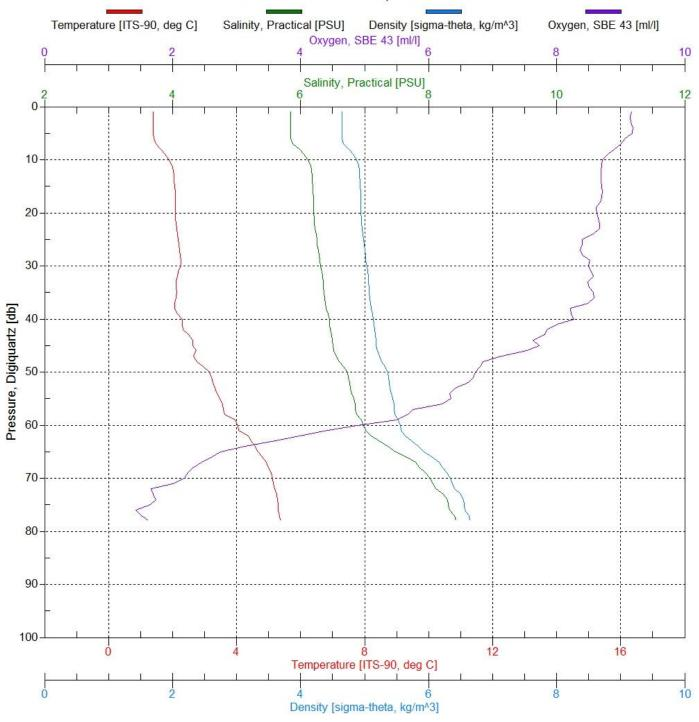




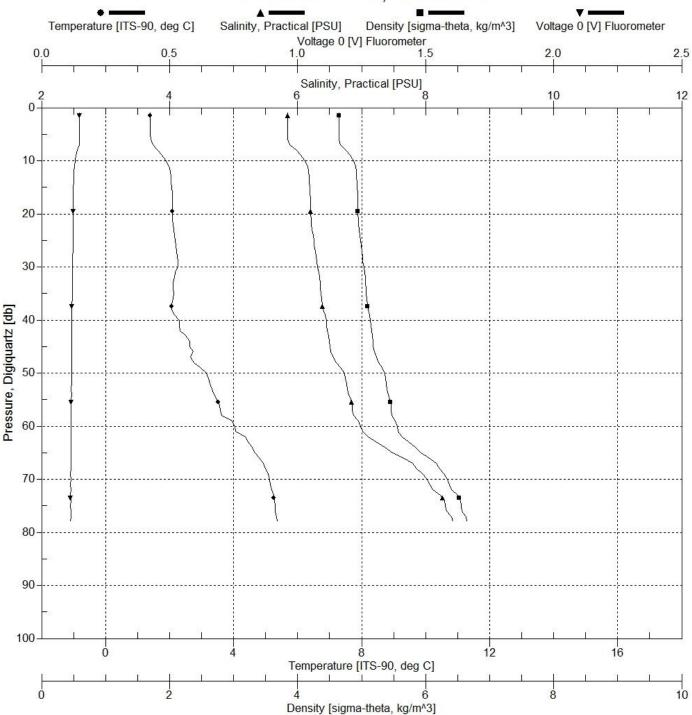
GF1 21.1.2017 19.40, a170049.cnv



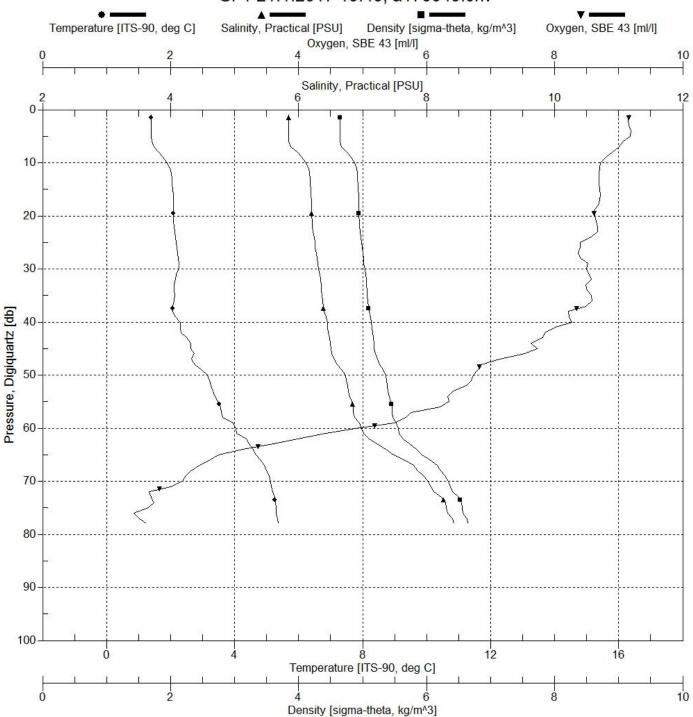
GF1 21.1.2017 19.40, a170049.cnv



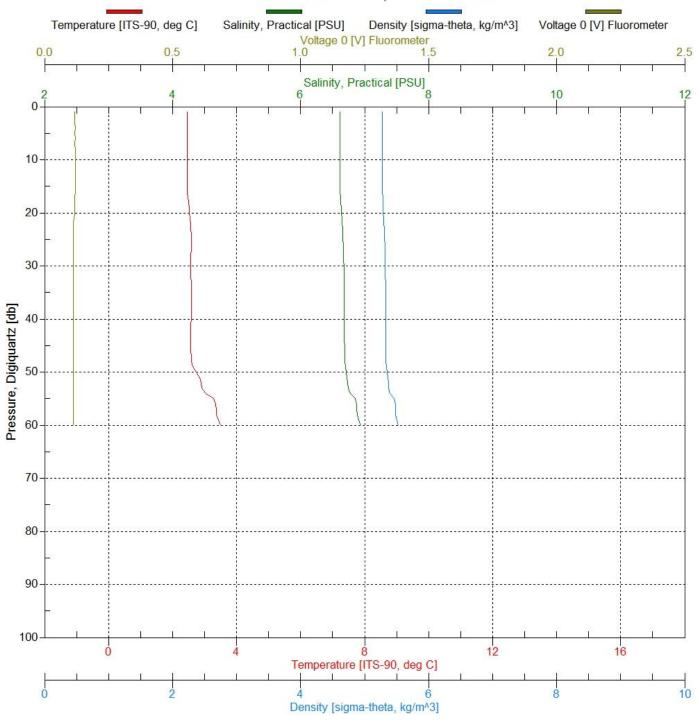




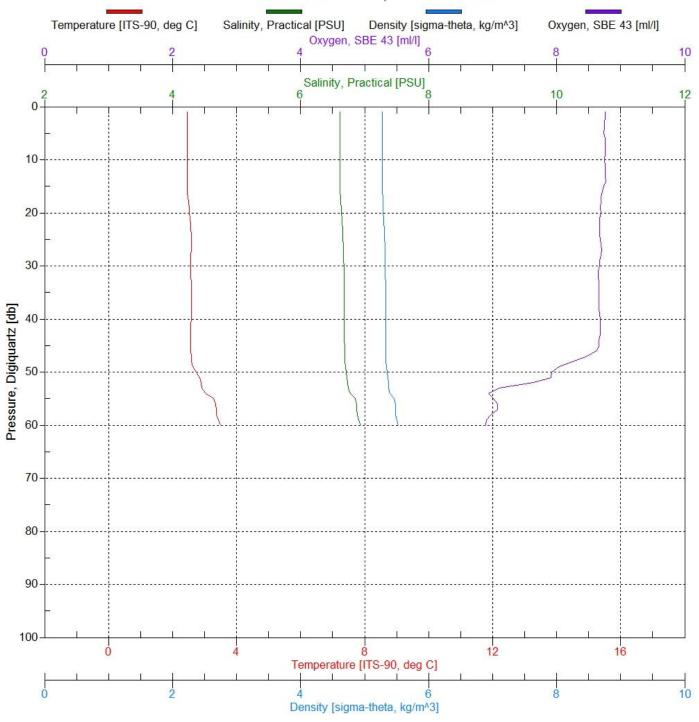




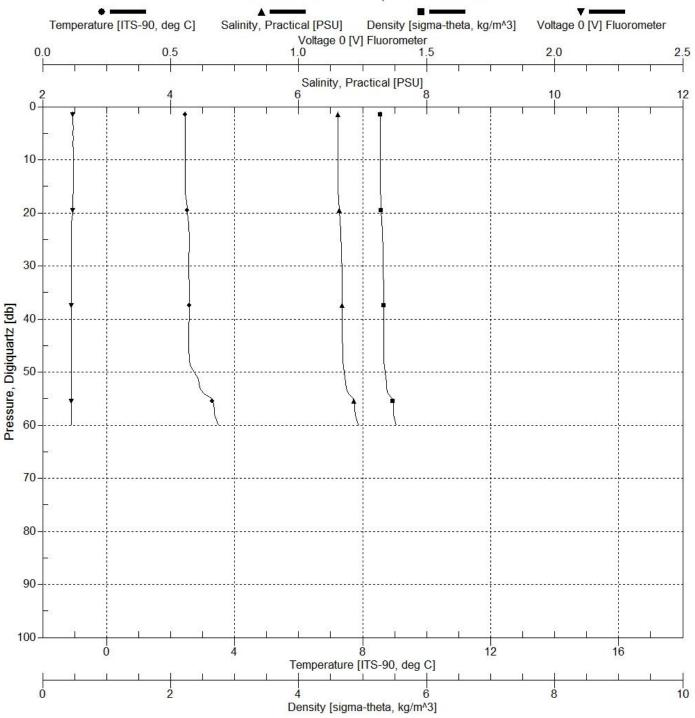
LL9 21.1.2017 23.10, a170050.cnv



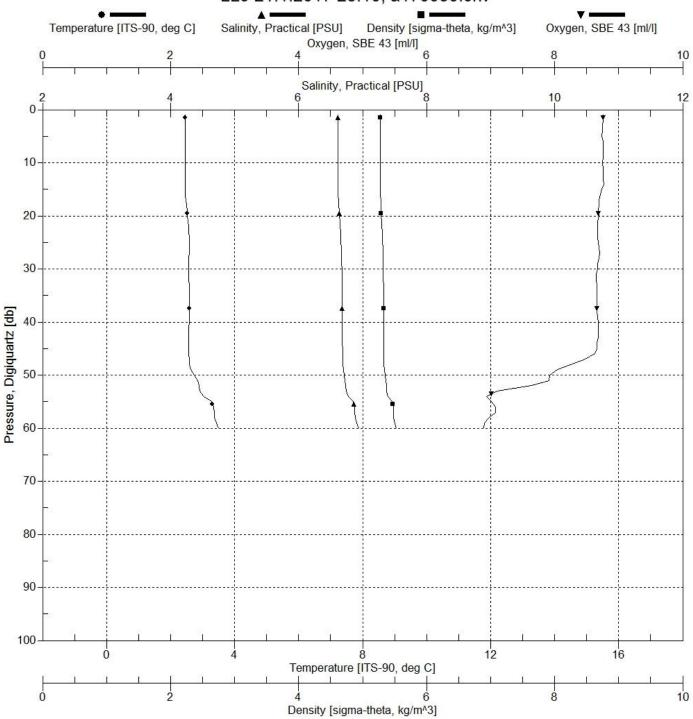
LL9 21.1.2017 23.10, a170050.cnv



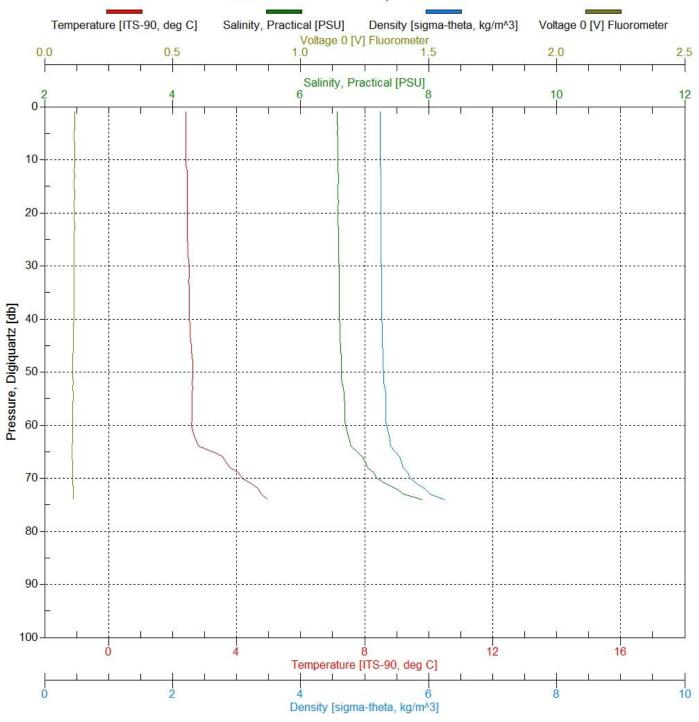
LL9 21.1.2017 23.10, a170050.cnv



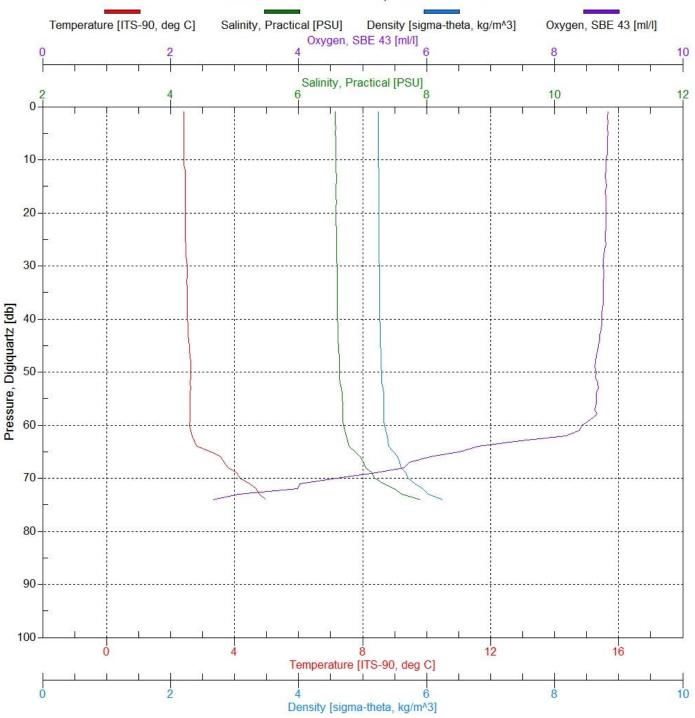




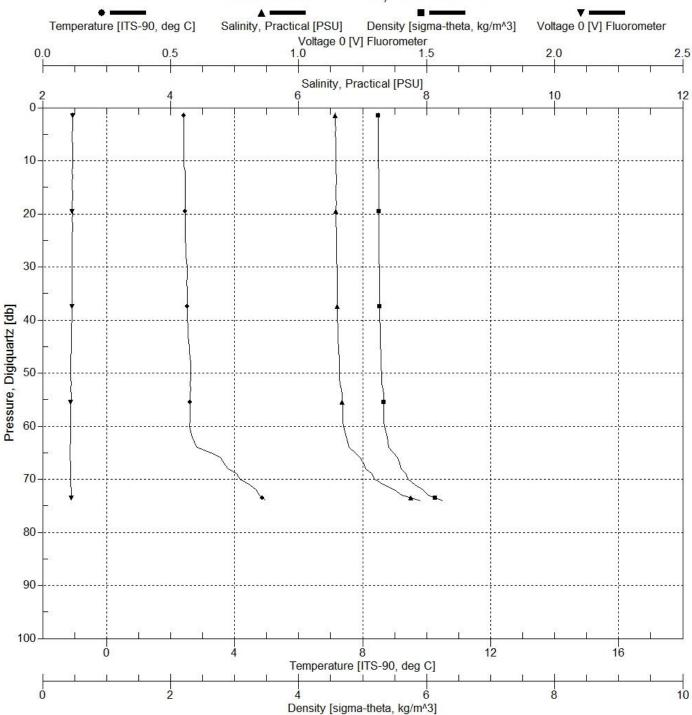
JML 22.1.2017 02.05, a170051.cnv



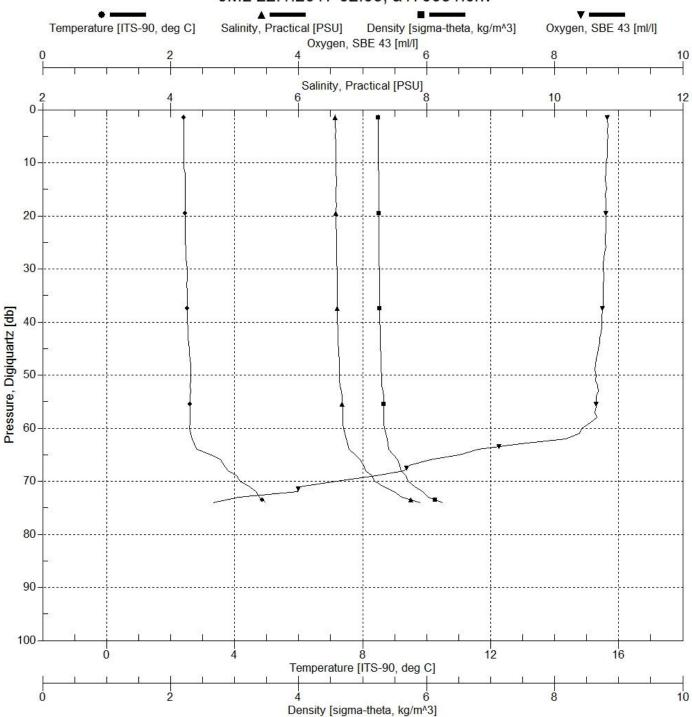
JML 22.1.2017 02.05, a170051.cnv



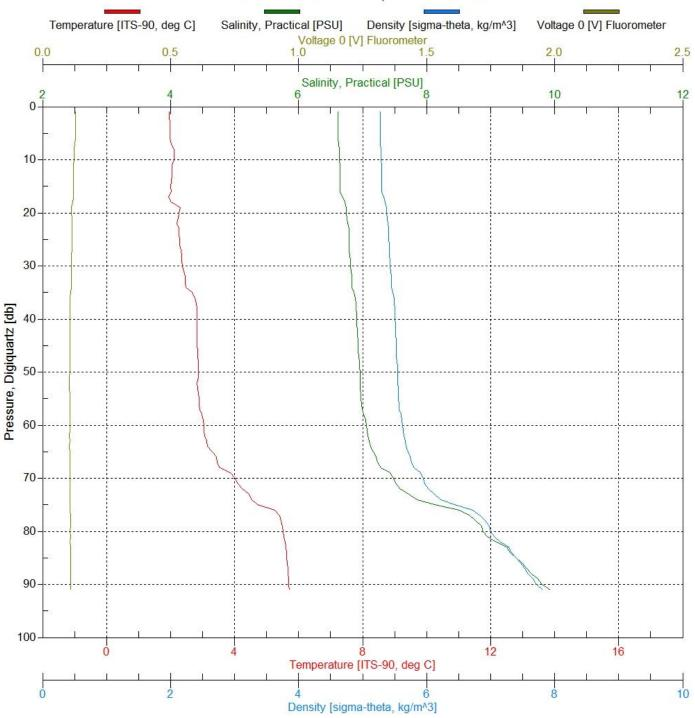




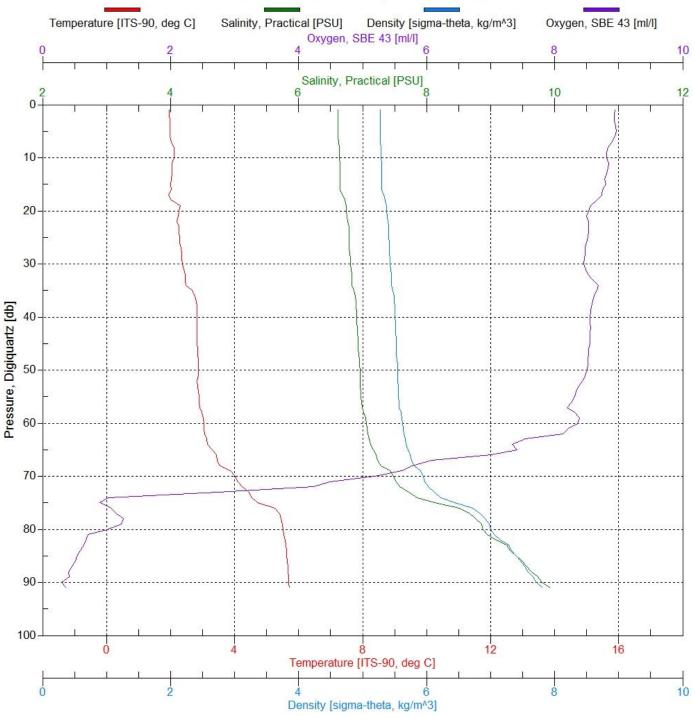




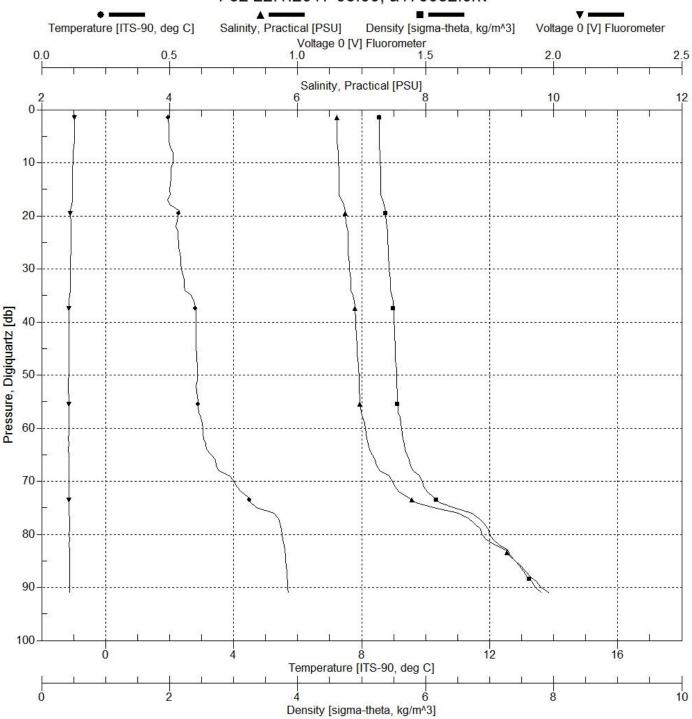
F62 22.1.2017 06.00, a170052.cnv



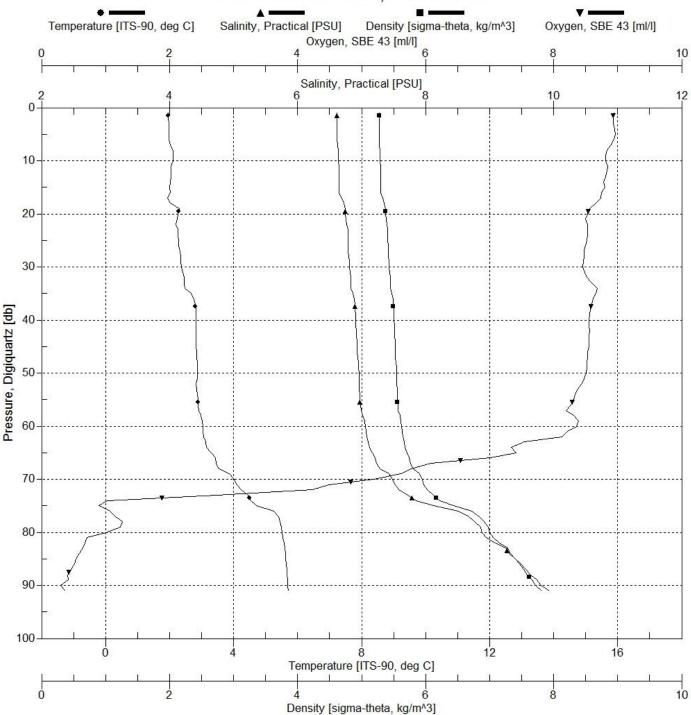
F62 22.1.2017 06.00, a170052.cnv



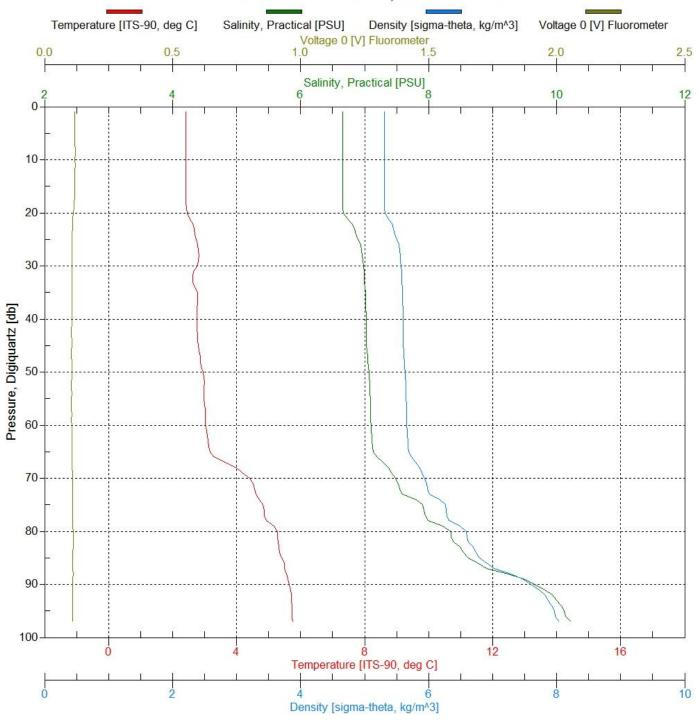
F62 22.1.2017 06.00, a170052.cnv



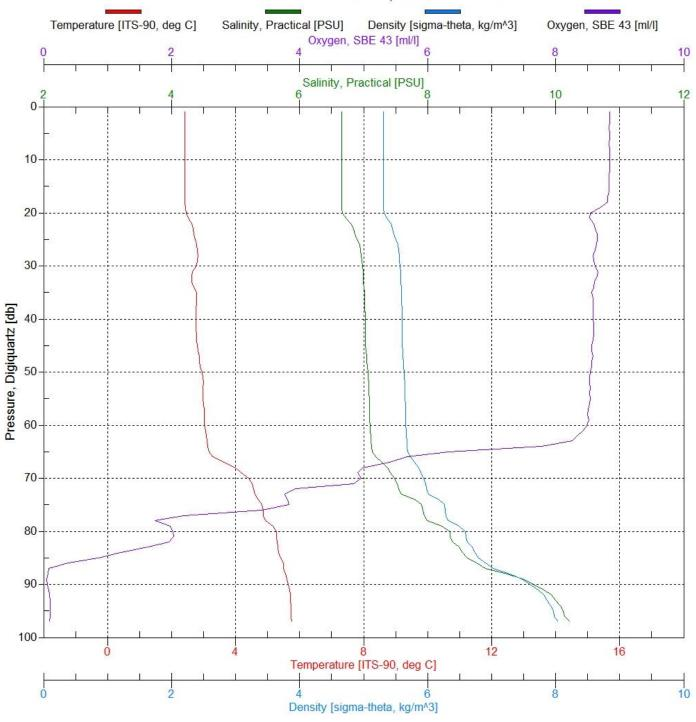




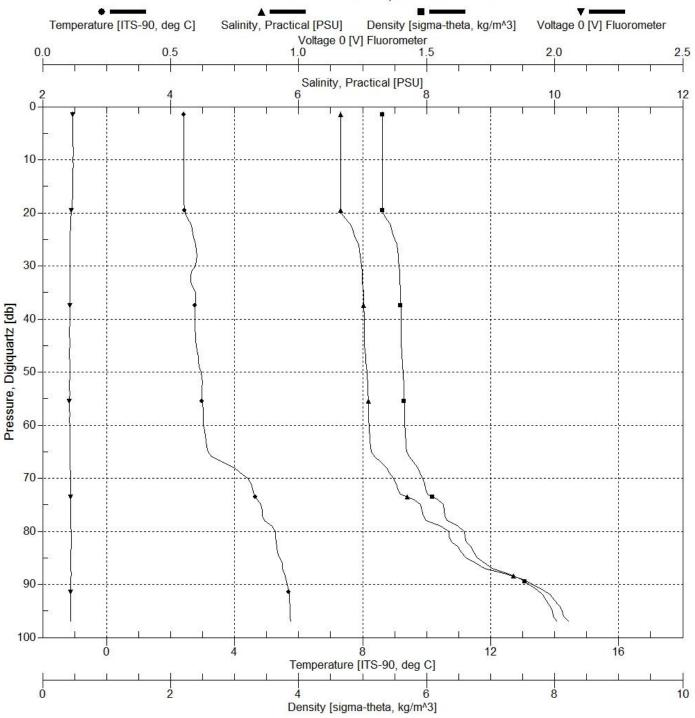
LL13 22.1.2017 12.55, a170053.cnv



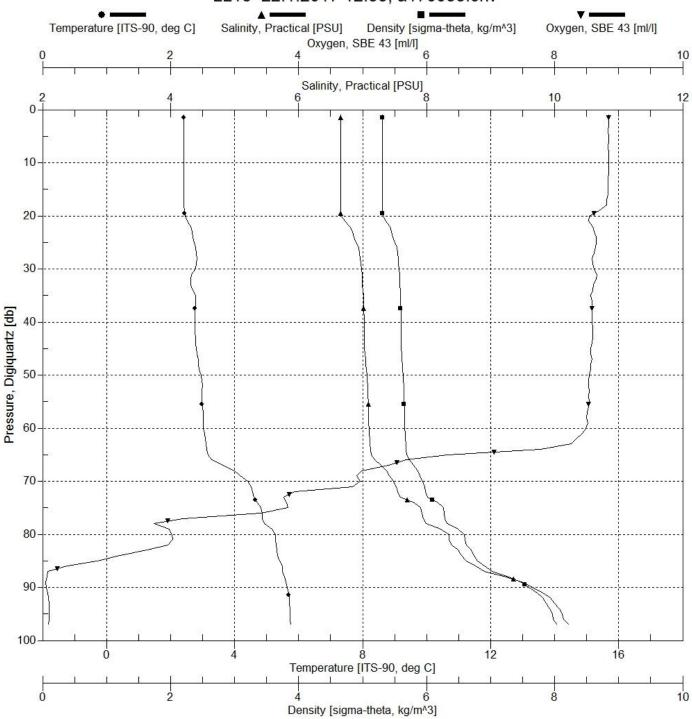
LL13 22.1.2017 12.55, a170053.cnv



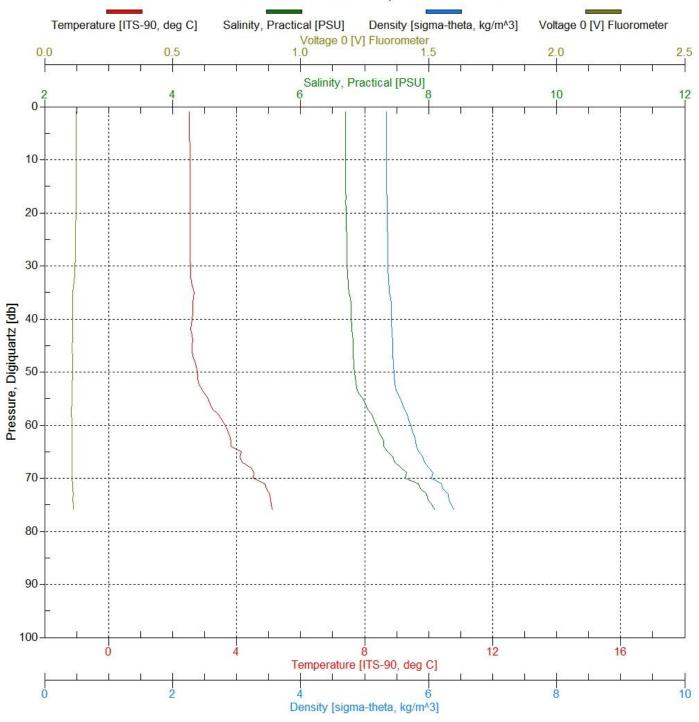
LL13 22.1.2017 12.55, a170053.cnv



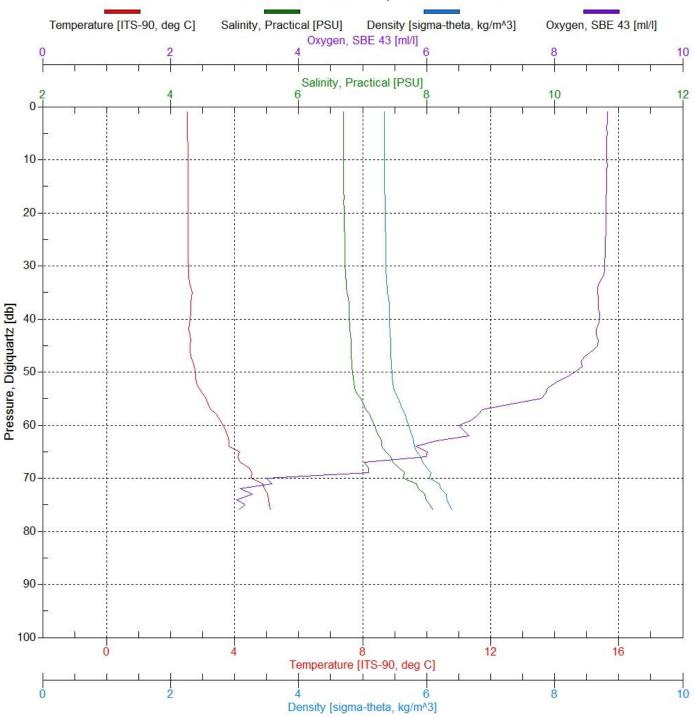




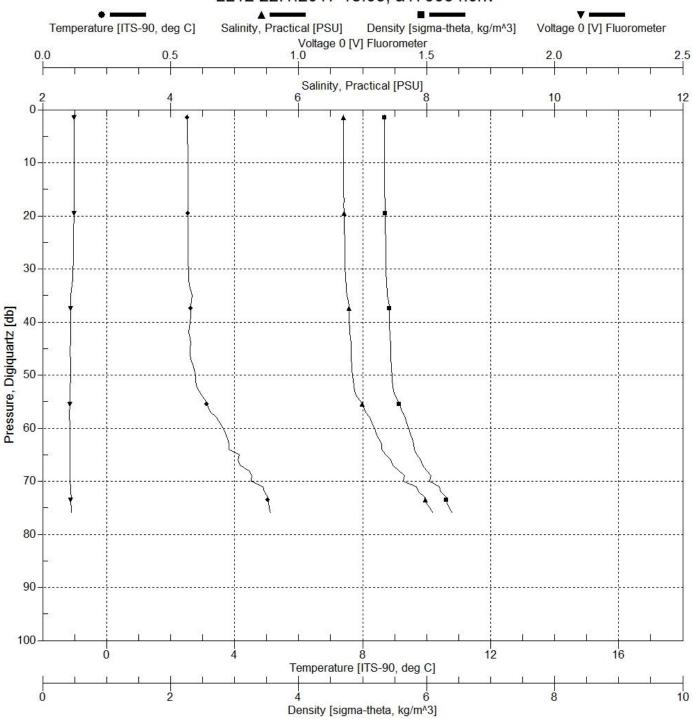
LL12 22.1.2017 18.05, a170054.cnv



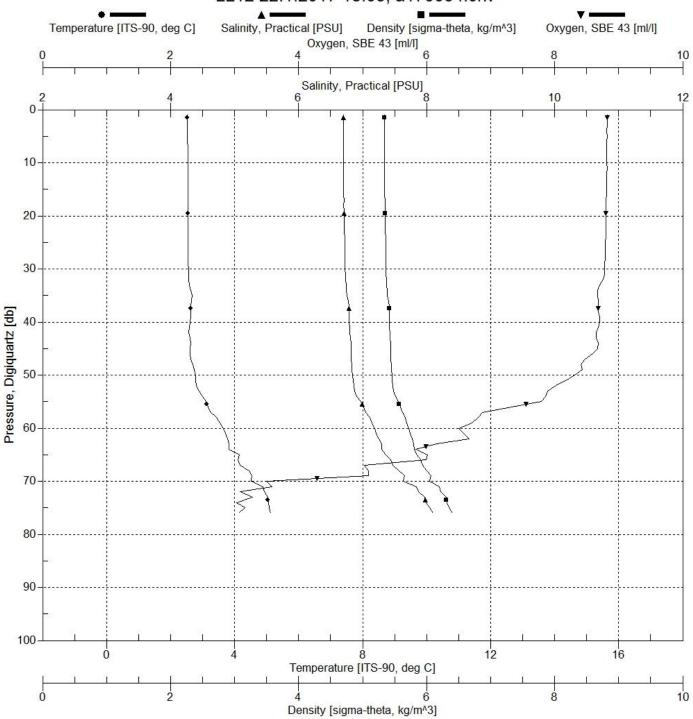
LL12 22.1.2017 18.05, a170054.cnv



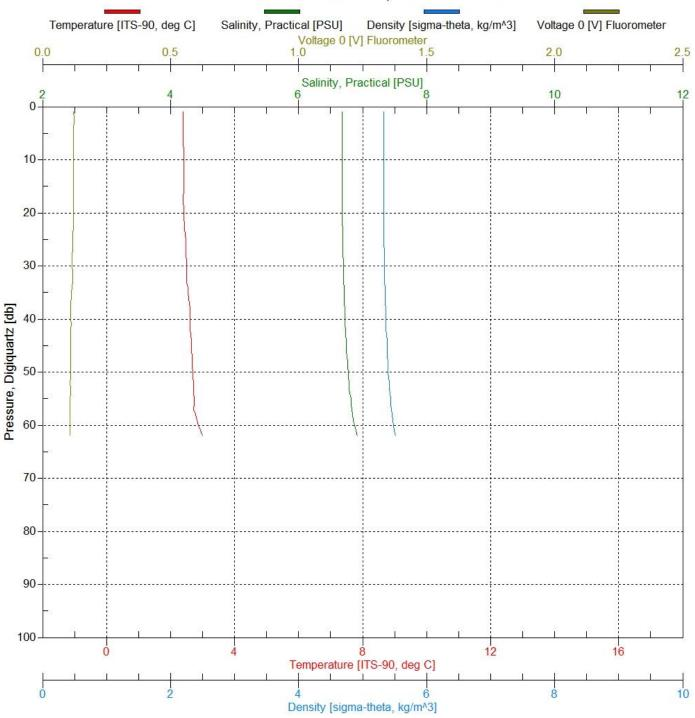
LL12 22.1.2017 18.05, a170054.cnv



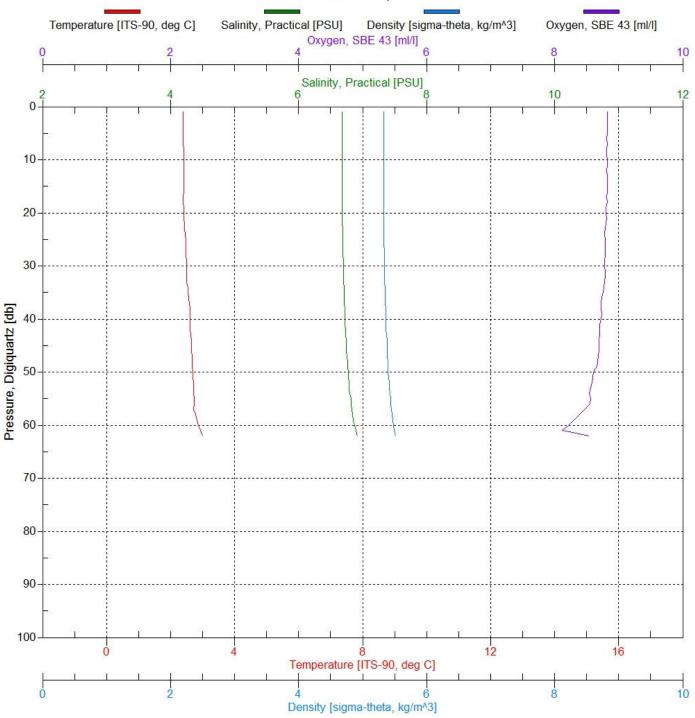




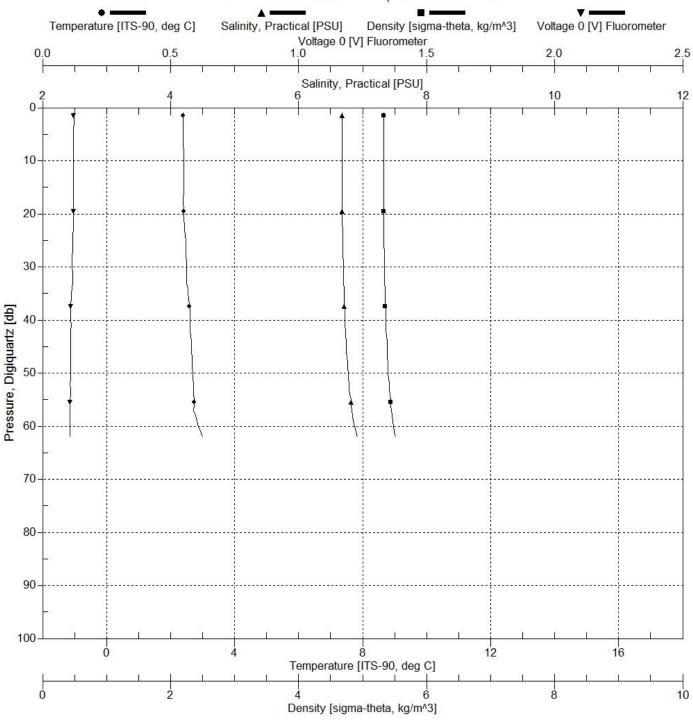
LL11 22.1.2017 20.25, a170055.cnv



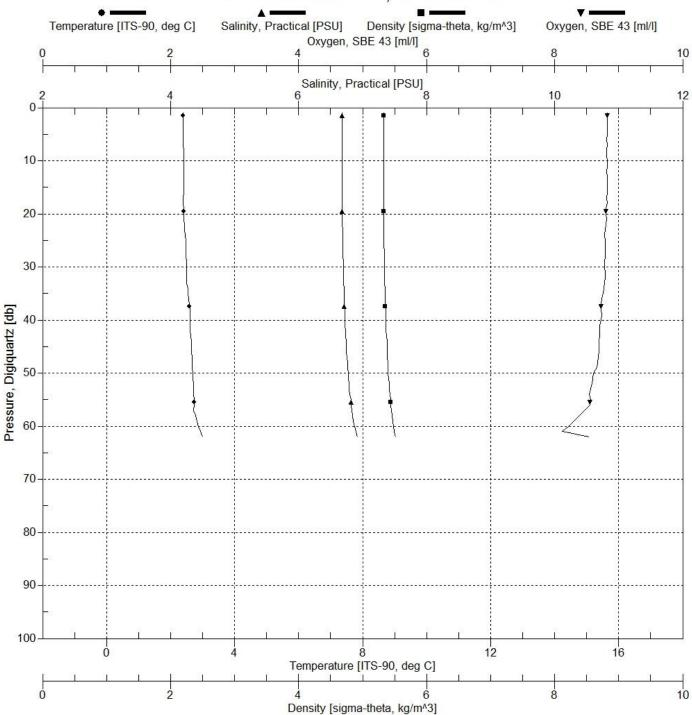
LL11 22.1.2017 20.25, a170055.cnv

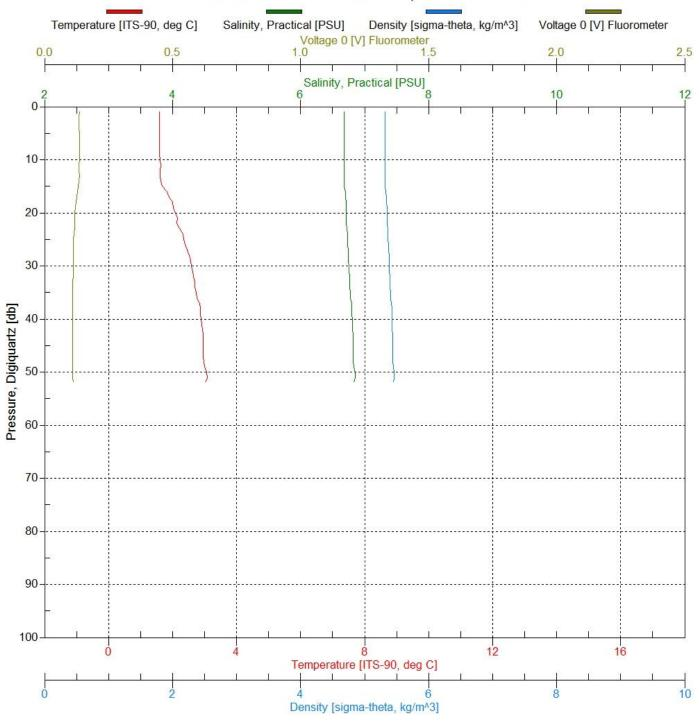


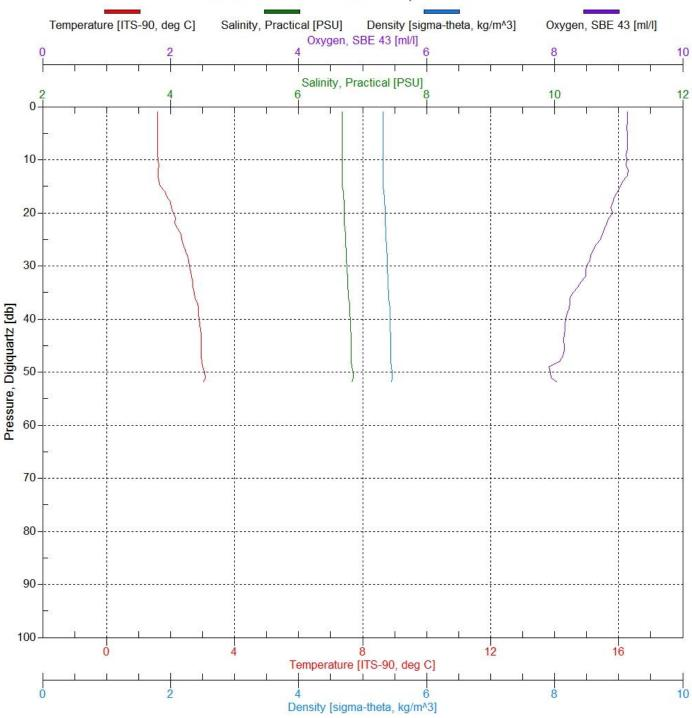
LL11 22.1.2017 20.25, a170055.cnv

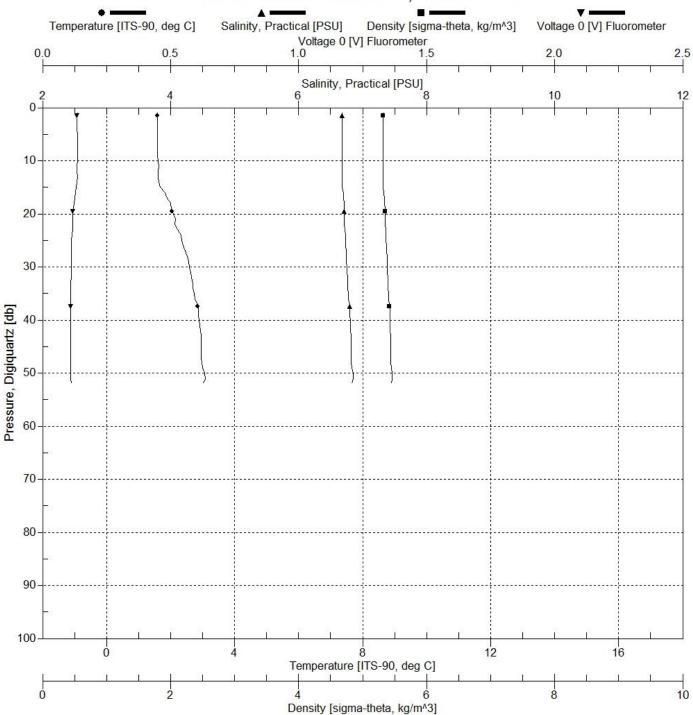


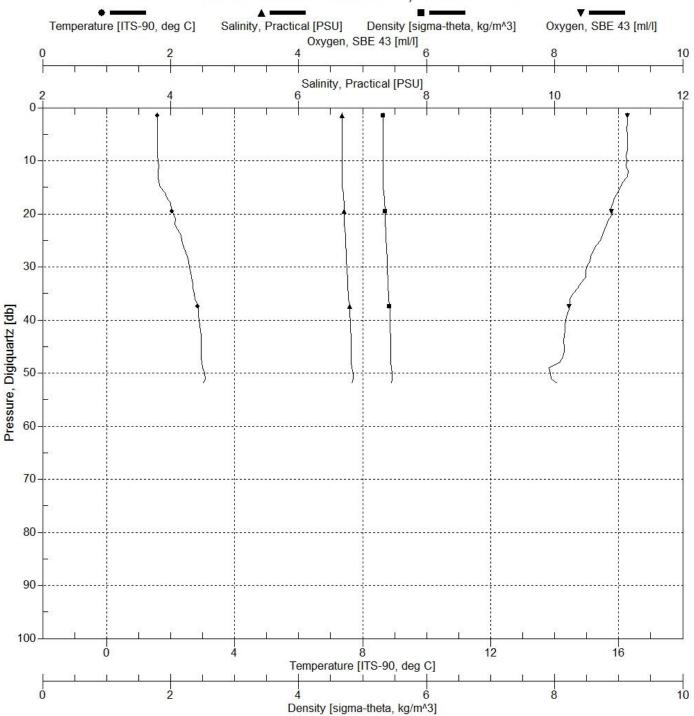




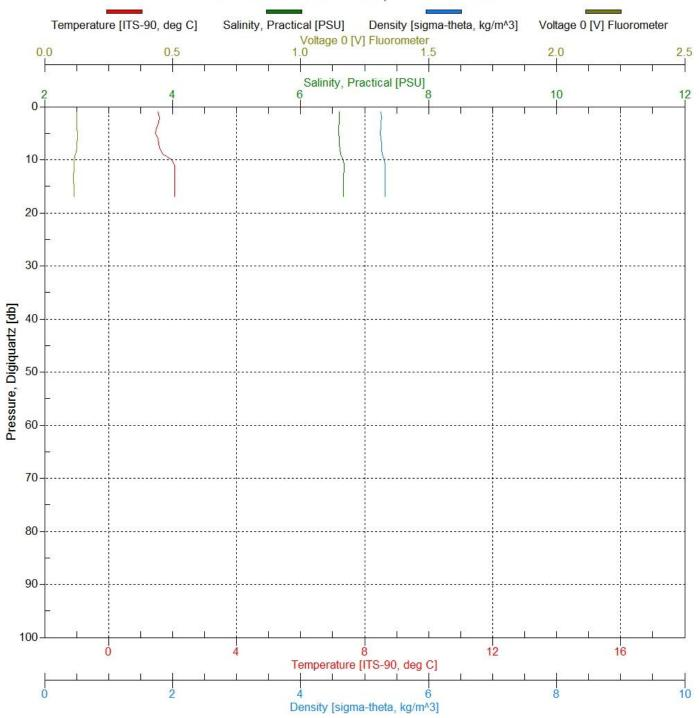








XII3 23.1.2017 02.25, a170057.cnv



XII3 23.1.2017 02.25, a170057.cnv

